10 REFERENCES

ES Executive Summary

- Baker & O'Brien. 2007. Southern California Crude Oil Outlook, 2007 2040. Prepared for Plains All American Pipeline, L.P., August 30.
- 4 United States Army Corps of Engineers and Los Angeles Harbor Department (USACE and LAHD).
- 5 1992. Final Environmental Impact Statement/Environmental Impact Report for the Deep
- 6 Navigation Improvements, Los Angeles and Long Beach Harbors, San Pedro Bay, California.
- 7 September.

8 1.0 Introduction

- Baker & O'Brien. 2007. Southern California Crude Oil Outlook, 2007 2040. Prepared for Plains All
 American Pipeline, L.P., August 30.
- 11 California Energy Commission (CEC). 2007a. 2007 Integrated Energy Policy Report (Final Commission
- Report). CEC-100-2007-008-CMF. Online at http://www.energy.ca.gov/2007publications/CEC-
- 13 100-2007-008/CEC-100-20<u>07-008-CMF.PDF</u>, accessed March 2008.
- 14 . 2007b. 2007 Integrated Energy Policy Report (Final Committee Report). CEC-100-2007-008-
- 15 CTF. Online at <a href="http://www.energy.ca.gov/2007publications/CEC-100-2007-008/CEC-1
- 16 008-CTF.PDF, accessed March 2008.
- 17 ______. 2007c. Transportation Energy Forecasts for the 2007 Integrated Energy Policy Report. Final
- 18 Staff Report, CEC-600-2007-009-SF. August.
- 19 . 2007d. Oil Supply Sources to California Refineries. Online at
- 20 http://www.energy.ca.gov/oil/statistics/crude oil receipts.html, accessed November 2007.
- 21 _____ . 2005. An Assessment of California's Petroleum Infrastructure Needs. Staff Report CEC-600-22 2005-009. April.

1	2003a. Transportation Fuels, Technologies, and Infrastructure Assessment Report.
2	Commission Report 100-03-013F. December.
3	2003b. 2003 Integrated Energy Policy Report. CEC Pub. No. 100-03-019. December.
4	California Energy Commission and California Air Resources Board (CEC and CARB). 2007. State
5	Alternative Fuels Plan. CEC-600-2007-011-CMF. Online at
6 7	http://www.energy.ca.gov/2007publications/CEC-600-2007-011/CEC-600-2007-011-CMF.PDF, accessed March 2008.
8	California State Lands Commission (CSLC). 2007a. LA/LB Crude Oil Discharged 1/1/2003-12/6/2007.
9	Marine Facilities Division.
10	2007b. Tesoro Long Beach Terminal: General Description Of Terminal. SLC WO.55. April.
11 12	2007c. Chevron Products Company El Segundo Marine Terminal: General Description Of Terminal. SLC WO.3. June.
13 14	2007d. ExxonMobil Pipeline Company, LA Berths 238 - 240 B & C: General Description Of Terminal. SLC WO.60. September.
14	Terminal. SEC WO.00. September.
15 16	2007e. BP Marine Terminal 1, Berth LB 121: General Description Of Terminal. SLC WO.52. April.
17	2007f. BP Terminal 2 (Berth LB 76-78): General Description Of Terminal. SLC WO.57. April.
18	2007g. Final Statement of Reasons for Proposed Building Standards of the California State
19 20	Lands Commission Regarding The 2001 California Building Code California Code Of Regulations, Title 24, Part 2, Marine Oil Terminals, Chapter 31-F (MOTEMS).
21	Endresen, Bakke, Holmvang, Berglen and Sorgard. 2005. "Improved Modeling of Ship SO2 Emissions
22	- A Fuel Based Approach." Atmospheric Environment. Article in press. Available at
23	http://www.sciencedirect.com.
24	Entec UK Limited / European Commission. 2002. Quantification of Emissions from Ships Associated
25	with Ship Movements Between Ports in the European Community. July.
26	Hayes, Brian. 2005. Infrastructure: A Field Guide to the Industrial Landscape. New York: W.W. Norton
27	& Company.
28	Los Angeles, City of. 2006. Los Angeles CEQA Thresholds Guide: Your Resource for Preparing CEQA
29	Analyses in Los Angeles. Prepared by the City of Los Angeles. Available at:
30	http://www.cityofla.org/EAD/EADWeb-AQD/thresholdsguide.htm.

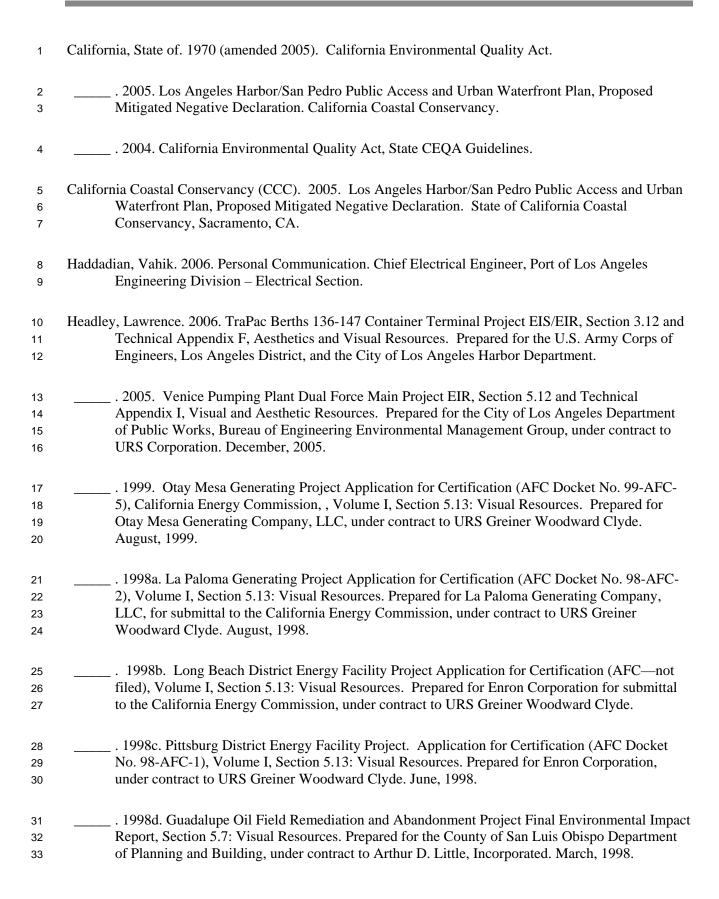
1	Los Angeles, City of, California Department of Fish and Game, U.S. Fish and Wildlife Service, and U.S.
2	Army Corps of Engineers. 2006. California Least Tern Nesting Site Memorandum of Agreement
3	(MOA). Harbor Department Agreement 2474.
4	Los Angeles Harbor Department (LAHD). 2006. Port Master Plan with Amendments. Los Angeles,
5	California. Passed initially in 1979; revised February 2006.
6	. 1999. Pier 400 Container Terminal and Transportation Corridor Project. Draft Supplemental
7	Environmental Impact Report. SCN 98031135. ADP No. 980107-003. January.
8	1983. Risk Management Plan with Amendments. Los Angeles, California. November.
Ü	1765. Risk Management Flan with Amendments. 265 Angeles, Camornia. November.
9	Los Angeles Harbor Department (LAHD) and Port of Long Beach. 2006. Draft San Pedro Bay Ports
10	Clean Air Action Plan Technical Report. November. Available at:
11	http://www.portoflosangeles.org/DOC/REPORT_Clean_Air_Tech.pdf.
12	Pacific L.A. Marine Terminal LLC (PLAMT). 2007. Classes and Characteristics of Tankers. Online at
13	http://www.pacificenergypier400.com/index2.php?id=16, accessed October 2007.
14	Port of Long Beach. 2007. BP Pipeline – Pier T. Online at
15	http://www.polb.com/facilities/cargotenant/liquid_bulk/bp_piert.asp, accessed December 2007.
13	nttp.//www.poto.com/racinties/cargotenant/nquia_bunk/op_piert.asp, accessed December 2007.
16	United States Army Corps of Engineers and Los Angeles Harbor Department (USACE and LAHD).
17	1992. Final Environmental Impact Statement/Environmental Impact Report for the Deep
18	Navigation Improvements, Los Angeles and Long Beach Harbors, San Pedro Bay, California.
19	September.
20	U.S. Department of Transportation Maritime Administration (USDOT MARAD). 2006. Vessel Calls at
21	U.S. & World Ports, 2005. April. Online at
22	http://www.marad.dot.gov/MARAD_statistics/2005%20STATISTICS/Vessel%20Calls%20at%2
23	<u>0U%20S%20&%20World%20Ports%202005.pdf</u> , accessed January 2008.
24	Wharton Econometrics Forecasting Associates (WEFA). 1991. The 1991 Update to the San Pedro Bay
25	Waterborne Trade 2020 Forecast. Final report prepared for the Ports of Long Beach and Los
26	Angeles.
	6 4
27	1989. The 1989 Update to the San Pedro Bay Waterborne Trade 2020 Forecast. Final report
28	prepared for the Ports of Long Beach and Los Angeles.
29	1987. San Pedro Bay Cargo Forecasting Project 2020. Final report prepared for the Ports of
30	Long Beach and Los Angeles.

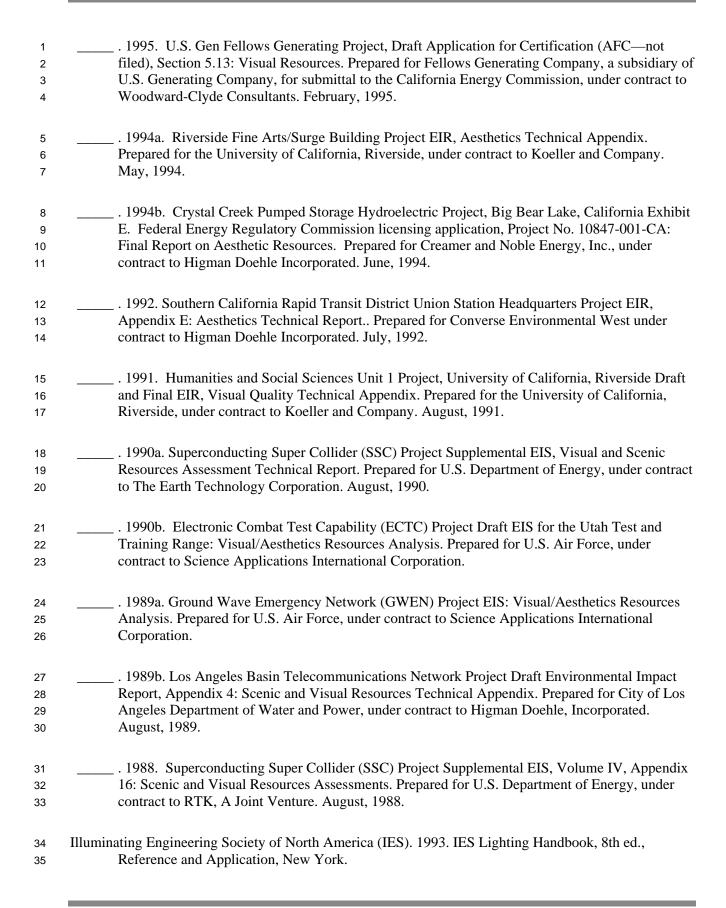
Project Description 2.0

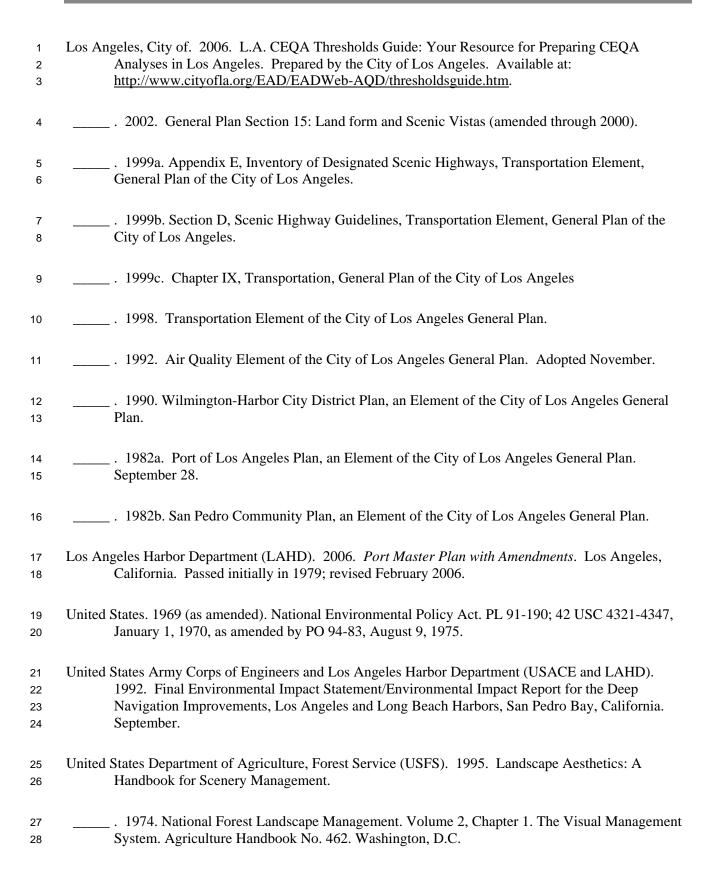
Baker & O'Brien. 2007. Southern California Crude Oil Outlook, 2007 – 2040. Prepared for Plains All 2 American Pipeline, L.P., August 30. 3 California Department of Transportation (Caltrans). 2007. Summary: Schuyler Heim Bridge 4 Replacement and SR-47 Expressway Project Draft Environmental Impact 5 Statement/Environmental Impact Report and Section 4(f) Evaluation. August. 6 California Energy Commission (CEC). 2007a. 2007 Integrated Energy Policy Report (Final Commission 7 Report). CEC-100-2007-008-CMF. Online at http://www.energy.ca.gov/2007publications/CEC-8 100-2007-008/CEC-100-2007-008-CMF.PDF, accessed March 2008. 9 . 2007b. 2007 Integrated Energy Policy Report (Final Committee Report). CEC-100-2007-008-10 CTF. Online at http://www.energy.ca.gov/2007publications/CEC-100-2007-008/CEC-100-2007-11 008-CTF.PDF, accessed March 2008. 12 . 2007c. Transportation Energy Forecasts for the 2007 Integrated Energy Policy Report. Final 13 Staff Report, CEC-600-2007-009-SF. August. 14 . 2006. Recommendations for a Bioenergy Plan for California. CEC-600-2006-004-F. April. 15 Online at http://www.energy.ca.gov/2006publications/CEC-600-2006-004/CEC-600-2006-004-16 F.PDF accessed March 2008. 17 . 2005. An Assessment of California's Petroleum Infrastructure Needs. Staff Report CEC-600-18 2005-009. April. 19 California Energy Commission and California Air Resources Board (CEC and CARB). 2007. State 20 Alternative Fuels Plan. CEC-600-2007-011-CMF. Online at 21 http://www.energy.ca.gov/2007publications/CEC-600-2007-011/CEC-600-2007-011-CMF.PDF, 22 accessed March 2008. 23 California State Lands Commission (CSLC). 2007. Final Statement of Reasons for Proposed Building 24 Standards of the California State Lands Commission Regarding The 2001 California Building 25 Code California Code Of Regulations, Title 24, Part 2, Marine Oil Terminals, Chapter 31-F 26 (MOTEMS). 27 . 2004. Notice of Proposed Rulemaking, by California State Lands Commission, Regarding the 28 2001 California Building Code, California Code of Regulations, Title 24, Part 2, Marine Oil 29 Terminals, Chapter 31F. http://www.slc.ca.gov/Division_Pages/MFD/MOTEMS/NOPR5-17-30 2004.doc. 31 32 Curry & Kerlinger, LLC. 2006. Birds and Wind Power. http://www.currykerlinger.com/windpower.htm

1	Danish Wind Industry Association. 2003. Birds and Wind Turbines. Available at: http://www.windpower.org/en/tour/ env/birds.htm
3	Keane Biological Consulting. 2005. Breeding Biology of the California Least Tern in Los Angeles
4	Harbor, 2005 Season. Prepared for Los Angeles Harbor Department, Environmental
5	Management Division.
3	Wallagement Division.
6 7	Los Angeles, City of. 1999a. San Pedro Community Plan, A Part of the General Plans - City of Los Angeles.
8	1999b. Wilmington-Harbor City Community Plan, A Part of the General Plans - City of Los Angeles.
10	1992. City of Los Angeles General Plan has an Air Quality Element.
11	1982. Port of Los Angeles Plan, an Element of the City of Los Angeles General Plan.
12	September 28.
13	Los Angeles Harbor Department (LAHD). 2006. Port Master Plan with Amendments. Los Angeles,
14	California. Passed initially in 1979; revised February 2006.
15	2000. Risk Management Analysis for Westway Terminal, Berths 70-71 Addition of Product:
15	
16	Methyl Methacrylate. February.
17	1997. Risk Management Analysis for GATX Berths 70-71
	Nisk Management Marysis for Office Bertals 70 71
10	1996a. Risk Management Analysis for GATX Berths 70-71 Addition of Product: Metam
18	
19	Sodium. May.
20	1996b. Risk Management Analysis for GATX Berths 70-71 Addition of Products: Pluradyne
21	& Cyclohexanone. July.
21	& Cyclonexanone. July.
22	1995. Risk Management Analysis for GATX Lease Renewal Berths 70-71. July.
22	. 1775. Risk Management Analysis for GATTA Lease Renewal Berthis 70-71. July.
23	1987. Worldport LA Hazardous Facilities Relocation Plan and Implementation Program.
24	October, 1987.
27	Getober, 1907.
25	1985. Risk Management Analysis of Proposed GATX Expansion and Additional Products
26	Berths 70-71. February.
	·
27	1983. Risk Management Plan with Amendments. Los Angeles, California. November.
28	Los Angeles Regional Water Quality Control Board (LARWQCB). 1994. Update Water Quality Control
29	Plan Los Angeles Region (4) Santa Clara River and Los Angeles River Basins.

1 2 3	Moffatt and Nichol. 2005. Evaluation of a Single Point Mooring Offshore the Port of Los Angeles as Permitting Alternative to Pier 400, Berth 408 for Crude Oil Import. Prepared for Pacific Energ Partners, L.P. August.
4	Morgan, Captain James. 2005. Chief Port Pilot, Port of Los Angeles, personal communication.
5	Los Angeles Harbor Department (LAHD) and Port of Long Beach. 2006. Draft San Pedro Bay Ports
6 7	Clean Air Action Plan Technical Report. November. Available at: http://www.portoflosangeles.org/DOC/REPORT_Clean_Air_Tech.pdf.
8 9 10	Port of Long Beach. 2006. Port of Long Beach Southeast Basin Vessel Emissions Control Project. Prepared for Port of Long Beach by Environ International Corporation, Los Angeles, CA. August.
11 12 13	United States Army Corps of Engineers (USACE). 1992. Deep Draft Navigation Improvements, Los Angeles and Long Beach Harbors, San Pedro Bay, California. FEIS/EIR. SCH#20208710140 September.
14 15 16 17	United States Army Corps of Engineers and Los Angeles Harbor Department (USACE and LAHD). 1992. Final Environmental Impact Statement/Environmental Impact Report for the Deep Navigation Improvements, Los Angeles and Long Beach Harbors, San Pedro Bay, California. September.
18 19 20	Vickerman, Zacharay, Miller, and CH2M HILL. 1991. 2020 Operations, Facilities, and Infrastructure Requirements Study Supplemental Description, San Pedro Bay Ports of Los Angeles and Long Beach Cargo Handling.
21 22	Walsh, D. 2008. Email from Dave Walsh (LAHD) to Chris Cannon (LAHD). Personal communication February 19, 2008.
23 24	2007. Email from Dave Walsh (LAHD) to Chris Cannon (LAHD). Personal communication October 31, 2007.
25 26	Wharton Econometrics Forecasting Associates (WEFA). 1987. San Pedro Bay Cargo Forecasting Project 2020. Final report prepared for the Ports of Long Beach and Los Angeles.
27	3.0 Affected Environment and
28	Environmental Analysis
29	3.1 Aesthetics and Visual Resources
30 31	Baker & O'Brien. 2007. Southern California Crude Oil Outlook, 2007 – 2040. Prepared for Plains All American Pipeline, L.P., August 30.







6

- U.S. Department of Agriculture Soil Conservation Service (USDA). 1978. Procedures to Establish 1 Priorities in Landscape Architecture. Technical Release No. 65, Washington, D.C. 2
- United States Department of Transportation, Federal Highway Administration (FHWA). 1981. Visual 3
- Impact Assessment for Highway Projects. Publication No. FHWA-HI-88-054. Office of 4
- 5 Environmental Policy, Washington, D.C.

3.2 Air Quality and Meteorology

- Association of Environmental Professionals (AEP). 2007. Alternative Approaches to Analyze 7
- Greenhouse Gas Emissions and Global Climate Change in CEQA Documents. Hendrix, Michael 8
- and Cori Wilson et. al. April 10, 2007. 9
- Baker & O'Brien. 2007. Southern California Crude Oil Outlook, 2007 2040. Prepared for Plains All 10 American Pipeline, L.P. August 30. 11
- California Air Resources Board (CARB). 2007. Proposed Early Actions to Mitigate Climate Change in 12
- California. April 20. 13
- . 2006a. Combined California ARB and U.S. EPA standards for off-road compression ignition 14
- engines. Web site: 15
- http://www.arb.ca.gov/msprog/ordiesel/documents/Off-Road%20Diesel%20Stds.xls 16
- . 2006b. Diesel Particulate Matter Exposure Assessment Study for the Ports of Los Angeles and 17 Long Beach – Final Report.
- 18
- . 2006c. Health and Air Pollution. Web site: 19
- http://www.arb.ca.gov/research/health/health.htm 20
- . 2006d. Emission Reduction Plan for Ports and Goods Movement in California. Web site: 21
- http://www.arb.ca.gov/planning/gmerp/gmerp.htm. March. 22
- . 2005a. Regulation to Establish a Statewide Portable Equipment Registration Program. 23
- 24 Effective September 1, 2005.
- . 2005b. Final Regulation Order. Proposed Extension of the California Standards for Motor Vehicle 25
- Diesel Fuel to Diesel Fuel Used for Intrastate Diesel-Electric Locomotives and Harbor Craft. August 26
- 4. 27
- 2004. Fact Sheet, Climate Change Emission Control Regulations. Web site: 28
- http://www.arb.ca.gov/cc/factsheets/cc_newfs.pdf. December 10. 29
- 2002a. California Air Resources Board. Particulate Air Pollution and Morbidity in the 30
- California Central Valley: A High Particulate Pollution Region, 2002. 31

1	2002b. California Air Resources Board. Staff Report: Public Hearing to Consider Amendments to the Ambient Air Quality Standards for Particulate Matter and Sulfates, 2002.
3	California Climate Action Registry (CCAR), 2007. California Climate Action Registry General
4	Reporting Protocol. Version 2.2. March.
5	California Climate Change Center (CCCC) 2006. Economic Growth and Greenhouse Gas Mitigation in
6	California. University of California at Berkeley. August.
7	California Environmental Protection Agency (CalEPA). 2006. Climate Action Team Report to Governor
8 9	Schwarzenegger and the California Legislature. Web site: http://www.climatechange.ca.gov/climate-action-team/reports/index.html . March.
10 11	DieselNet. 2006. Emission Standards – United States Nonroad Diesel Engines. Web site: http://www.dieselnet.com/standards/us/offroad.html .
12 13	Entec UK Limited / European Commission (Entec). 2002. Quantification of Emissions from Ships Associated with Ship Movements Between Ports in the European Community. July.
14 15	Intergovernmental Panel on Climate Change (IPCC) 2007. <i>Climate Change 2007: The Physical Science Basis</i> . Web site: http://www.ipcc.ch/ipccreports/ar4-wg1.htm .
16	Jerrett, M., R.T. Burnett, R. Ma, C.A. Pope III, D. Krewski, K.B. Newbold, G. Thurston, Y. Shi, N.
17 18	Finkelstein, E.E. Calle, and M.J. Thun. 2005. Spatial analysis of air pollution and mortality in Los Angeles. <i>Epidemiology</i> 16 (6):727-36.
19 20	Koizumi, J. 2005. South Coast Air Quality Management District. Personal communication. September 21.
21	Krewski, D., R. Burnett, M.S. Goldberg, K. Koover, J. Siemiatycki, M. Jerrett, et al. 2000. Reanalysis of
22 23	the Harvard Six Cities Study and the American Cancer Society Study of particulate air pollution and mortality. Research Report of the Health Effects Institute.
24	Los Angeles, City of. 2006. L.A. CEQA Thresholds Guide: Your Resource for Preparing CEQA
25	Analyses in Los Angeles. Prepared by the City of Los Angeles. Web site:
26	http://www.cityofla.org/EAD/EADWeb-AQD/thresholdsguide.htm.
27	Massachusetts et al. Environmental Protection Agency [case No. 05-1120], April 2, 2007.
28	Office of Environmental Health Hazard Assessment (OEHHA). 2003. Air Toxics Hot Spots Program
29	Risk Assessment Guidelines. The Air Toxics Hot Spots Program Guidance Manual for
30	Preparation of Health Risk Assessments. August.
31	2002. Particulate Matter Health Effects and Standard Recommendations. Web site:
32	http://www.oehha.ca.gov/air/toxic_contaminants/PM10notice.html#may. May 9.

Pope, C.A., Burnett, R.T., Thun, M.J., Calle, E.E., Krewski, D., Ito, K., and Thurston, G. 2002. Lung 1 cancer, cardiopulmonary mortality, and long-term exposure to fine particulate air pollution. 2 JAMA. 287: 1123-1141. 3 Pope, C.A., Thun, M.J., Namboodiri, M.M., Dockery, D.W., Evans, J.S., Speizer, F.E., and Health, C.W. 4 5 1995. Particulate air pollution as a predictor of mortality in a prospective study of U.S. adults. Am. J. Respir. Crit. Car. Med. 151:669-674. 6 Los Angeles Harbor Department. (LAHD). 2006a. Air Quality Monitoring Results. Web site: 7 http://www.portoflosangeles.org/environment_aqm_results.htm 8 _____. 2006b. Air Quality Monitoring Work Plan for the Port of Los Angeles. 9 . 2005. No Net Increase (NNI) Task Force Final Report. June 21. Web site: 10 http://www.portoflosangeles.org/environment studies.htm 11 Los Angeles Harbor Department (LAHD) and Port of Long Beach. 2006. San Pedro Bay Ports Clean Air 12 Action Plan. Web site: http://www.portoflosangeles.org/environment air.htm. 13 Sarnat, J.A., P. Demokritou, and P. Koutrakis. 2003. Measurement of fine, coarse and ultrafine particles. 14 Ann 1st Super Sanita, 39(3):351-355. Web site: 15 http://www.iss.it/binary/publ/publi/393351.1108632056.pdf. 16 South Coast Air Quality Management District (SCAOMD). 2008. The Multiple Air Toxics Exposure 17 Study III (MATES-III) for the South Coast Air Basin. Planning Division. 18 . 2007a. Draft Program Environmental Impact Report for the 2007 AQMPD. Web site: 19 http://www.aqmd.gov/ceqa/documents/2007/aqmd/draftEA/07aqmp/aqmp_dpeir.html 20 _____. 2007b. South Coast Air Quality Management District Rules and Regulations. 21 2006a. Governing Board Meeting: Adopt the Staff Recommended Methodology for 22 Calculating PM_{2.5} and PM_{2.5} Regional and Localized Significance Thresholds to Determine PM_{2.5} 23 Significance in CEOA and NEPA Documents. October 6. 24 . 2006b. SCAQMD Air Quality Significance Thresholds. Web site: 25 http://www.aqmd.gov/ceqa/handbook/signthres.doc 26 . 2006c. Final Environmental Impact Report (EIR) for the Chevron Products Company - El 27 Segundo Refinery Heavy Crude Project. August. 28 . 2003. AQMD Air Quality Analysis Guidance Handbook. Chapter 4. 29 Web site: http://www.aqmd.gov/ceqa/hdbk.html. 30

1 2	2000. The Multiple Air Toxics Exposure Study II (MATES-II) for the South Coast Air Basin. Planning Division.
3	1993. CEQA Air Quality Handbook.
4	SCAQMD, CARB, Southern California Association of Governments, and USEPA. 2007. Draft Final
5	2007 Air Quality Management Plan. Web site:
6	http://www.aqmd.gov/aqmp/07aqmp/07AQMP_draftfinal.html
7	Smith, S. 2006. South Coast Air Quality Management District. Personal communication. November 15
8	Starcrest Consulting Group (Starcrest). 2007. Port-Wide Baseline Emissions Air Emissions Inventory.
9	United States Army Corps of Engineers and Los Angeles Harbor Department (USACE and LAHD).
10	1992. Final Environmental Impact Statement/Environmental Impact Report for the Deep
11	Navigation Improvements, Los Angeles and Long Beach Harbors, San Pedro Bay, California.
12	September.
13	United States Environmental Protection Agency (USEPA). 2007. Climate Change – Health and
14	Environmental Effects. Web site: http://www.epa.gov/climatechange/effects/ .
15	2006. Green Book Nonattainment Areas for Criteria Pollutants. Web site:
16	http://www.epa.gov/air/oaqps/greenbk/index.html.
17	2004. Air Quality Criteria for Particulate Matter, October.
18 19	2000. Regulatory Announcement - Heavy-Duty Engine and Vehicle Standards and Highway Diese Fuel Sulfur Control Requirements. EPA420-F-00-057. December.
20 21	1999. Control of Emissions of Air Pollution from New Marine Compression-Ignition Engines at or Above 37 kW, Final Rule. 40 Code of Federal Regulations, Part 89 et seq. December 29.
22 23	1998. Control of Emissions of Air Pollution from Nonroad Diesel Engines. 40 Code of Federal Regulations, Parts 9, 86, and 89. October 23.
24	1997. Compilation of Air Pollutant Emission Factors, AP-42. Volume I.
25	U.S. Green Building Council. 2005. LEED for New Construction & Major Renovations, Version 2.2.
26	October.
27	Western Region Climate Center. 2004. Long Beach WSCMO (045085), California - Period of Record
28	Monthly Climate Summary. Western Regional Climate Center. Web site:
29	http://www.wrcc.dri.edu/cgi-bin/cliMAIN.pl?calong.

3

18

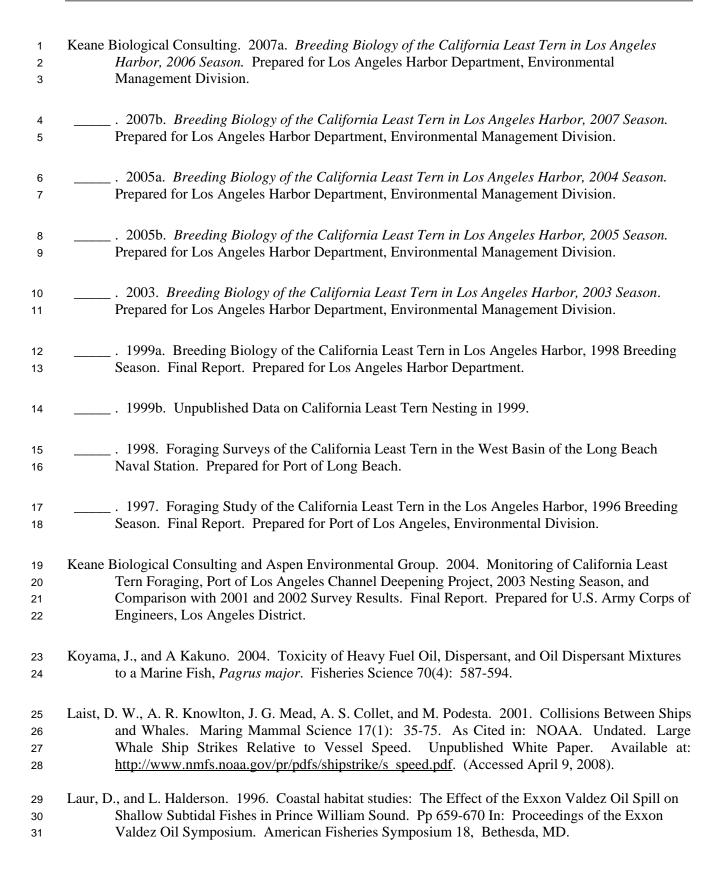
World Resources Institute (WRI/WBCSD). 2007. GHG Protocol Initiative. Web site: 1 http://www.ghgprotocol.org/templates/GHG5/layout.asp?type=p&MenuId=ODO5. 2

3.3 **Biological Resources**

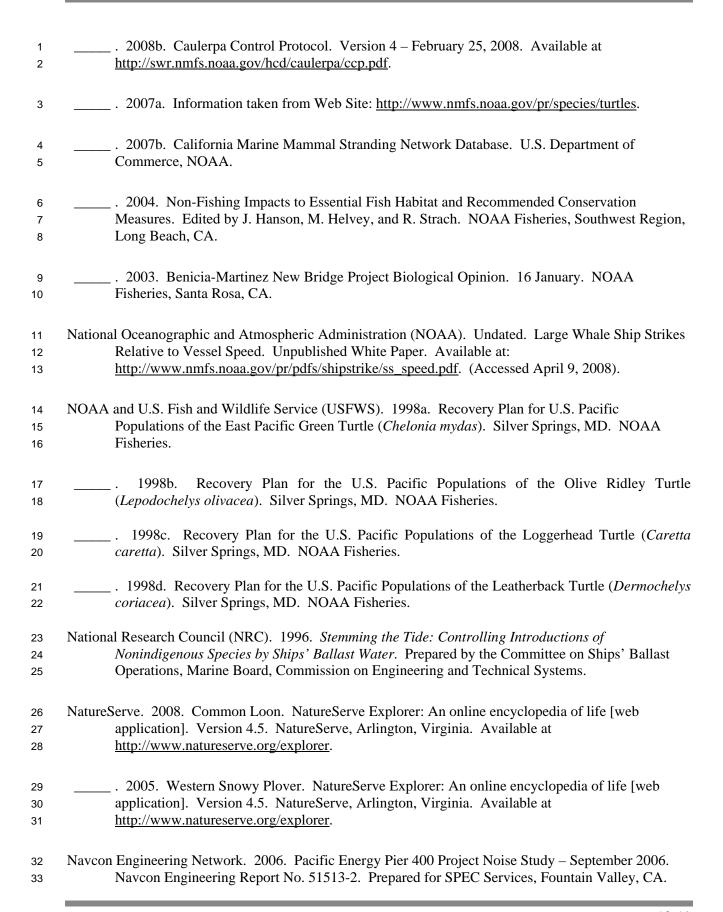
- Ames, J. A., and G. V. Morejohn. Evidence of White Shark (Carcharodon carcharias) Attacks on Sea 4 5 Otters (Enhydra lutris). California Department of Fish and Game Bulletin 66(4): 196-204.
- Baker & O'Brien. 2007. Southern California Crude Oil Outlook, 2007 2040. Prepared for Plains All 6 7 American Pipeline, L.P., August 30.
- Barlow, J. 1995. The Abundance of Cetaceans in California Waters. Part 1. Ship Surveys in Summer 8 and Fall of 1991. Fishery Bulletin 93: 1-14. 9
- Bent, AC. 1929. Life Histories of North American Shore Birds, Part 2. Reprinted in 1962. New York: 10 Dover Publications, Inc. 11
- BP Marine. 2004. Safety Data Sheet, DMA & F76. Sheet No. SM12103. Issued 23/03/2004. 12
- Brewer, G. 1983. Fish Spawning in the Los Angeles-Long Beach Harbors: Comparison with Shallow 13
- Open Coast Habitats off Southern California. National Oceanographic and Atmospheric 14
- Administration, National Marine Fisheries Service, Port of Long Beach. 15
- 16 Calambokidis, J. 1995. Blue Whales off California. Whalewatcher 29(1): 3-7.
- Calambokidis, J., G. H. Steiger, J. C. Cubbage, K. C. Balcomb, C. Ewald, S. Kruse, K. Wells, and R. 17
 - Sears. 1990. Sightings and Movements of Blue Whales off Central California 1986-88 from
- Photo-Identification of Individuals. Report to the International Whaling Commission. Special 19
- Issue 12: 343-348. 14-18 December 1995 (Abstract). Society for Marine Mammology, 20
- Lawrence, KS. 21
- California Burrowing Owl Consortium. 2008. Survey Protocol: Part II Survey. Available at: 22
- 23 http://www2.ucsc.edu/scpbrg/section1.htm.
- California Department of Fish and Game (CDFG). 2005. California Brown Pelican, *Pelecanus* 24
- occidentalis californicus. Habitat Conservation Planning Branch. 25
- http://www.dfg.ca.gov/hcpb/cgi-bin/read_one.asp?specy=birds&idNum=13. 26
- California Department of Transportation. 2001. San Francisco-Oakland Bay Bridge East Span Seismic 27
- 28 Safety Project, Pile Installation Demonstration Project. Marine Mammal Impact Assessment.
- PIDP EA 012081, PIDP 04-ALA-80-0.0/0.5, Caltrans Contract 04A0148, Task Order 205.10.90. 29
- California Natural Diversity Data Base (CNDDB). 2008. Special Animals. Available at: 30
- http://www.dfg.ca.gov/biogeodata/cnddb/pdfs/SPAnimals.pdf. 31

- 1 California State Lands Commission (CSLC). 2004. Ballast Water. Website available at:
- 2 <u>http://www.slc.ca.gov/Division_Pages/MFD/MFD_Programs/Ballast_Water/Ballast_</u>
- 3 <u>Water_Default.htm.</u> Accessed: August 26.
- 4 Carretta, J. V., J. Barlow, K. A. Forney, M. M. Muto, and J. Baker. 2001. U.S. Pacific Marine Mammal
- 5 Stock Assessments. NMGS, Southwest Fisheries Science Center. NOAA Technical
- 6 Memorandum NOAA-TM-NMFS-SWFSC-317.
- 7 Chilton, L. 2008. Cabrillo Marine Aquarium, personal communication with R. Thompson of SAIC. 10 April.
- 9 Collins, C. 2006a. Elegant Tern (Sterna elegans). Prepared for U.S. Fish and Wildlife Service.
- Available at http://www.fws.gov/bolsachica/ElegantTernprofile.htm. Accessed 28 September 2007.
- 2007.
- 12 _____ . 2006b. Black Skimmer (*Rhynchops niger*). Prepared for U.S. Fish and Wildlife Service.
- Available at http://www.fws.gov/bolsachica/BlackSkimmerprofile.htm. Accessed 28 September
- 14 2007.
- 15 Committee on Oil in the Sea. 2003. Oil in the Sea III: Inputs, Fates, and Effects. The National
- Academies Press, Washington, D.C. 280 pp. Available at:
- http://www.nap.edu/openbook/0309084385/html.
- 18 Cordaro. J. 2008. National Marine Fisheries Service, personal communication with R. Thompson of SAIC. 26 February.
- Dawson, E. Y., and M. S. Foster. 1982. Seashore Plants of California. California Natural History Guide 47. University of California Press, Berkeley and Los Angeles.
- Dawson, J.K., and R.E. Pieper. 1993. Zooplankton. Chapter 6, In: M.D. Dailey, D.J. Reish, and J.W.
- Anderson (eds.), Ecology of the Southern California Bight: A Synthesis and Interpretation.
- 24 University of California Press, Berkeley, CA.
- Den Hartog, C., and R. P. W. M. Jacobs. 1980. Effects of the "Amoco Cadiz" Oil Spill on an Eelgrass
- 26 Community at Roscoff (France) with Special Reference to the Mobile Benthic Fauna. *Helgoland*
- 27 *Marine Research* 33(1-4): 182-191.
- Environmental Quality Analysts and MBC. 1978. Long Beach Generating Station Marine Monitoring Studies 1974-19778. Final report. Prepared for Southern California Edison Company.
- Federal Register. 2005. Endangered Fish and Wildlife; Notice to Prepare and Environmental Impact Statement. Vol. 70, No. 7, Tuesday, January 11, 2005.
- Forney, K. A., J. Barlow, and J. V. Carretta. 1995. The Abundance of Cetaceans in California Waters.
- Part II: Aerial Surveys in Winter and Spring of 1991 and 1992. Fishery Bulletin 93:15-26.

1 2 3	399-410 in D. C. Malins, ed. Effects of Petroleum on Arctic and Subarctic Marine Environmenta and Organisms. Vol I. Nature and Fate of Petroleum. Academic Press, Inc., New York.
4 5	Geraci, J. R., and D. J. St. Aubin. 1980. Offshore Petroleum Resource Development and Marine Mammals: A Review and Research Recommendations. <i>Marine Fisheries Review</i> 42(11):1-12.
6 7	Gregorio, D., and J. Layne. 1997. Port of Los Angeles Invasive Species Literature Review. Southern California Marine Institute.
8 9 10 11	Harbor Environmental Projects (HEP). 1980. The Marine Environment in Los Angeles-Long Beach Harbors During 1978. Marine Studies of San Pedro Bay, California, Part 17. Allan Hancock Foundation and Office of Sea Grant Programs, Institute of Marine and Coastal Studies, University of Southern California.
12 13 14 15	Hastings, M.C. and A.N. Popper, 2005. Effects of Sound on Fish. California Department of Transportation Contract No. 43A0139, Task Order 1. Web site: http://www.wsdot.wa.gov/environment/biology/bio_FishWildlife.htm . Accessed November 2006.
16 17 18	Horn, M. A., and L. G. Allen. 1981. A Review of Synthesis of Ichthyofaunal Studies in the Vicinity of Los Angeles and Long Beach Harbors, Los Angeles County, California. Final report. Prepared for U.S. Fish and Wildlife Service.
19 20 21	Jacobs, R. P. W. M. 1980. Effects of the 'Amoco Cadiz' Oil Spill on the Seagrass Community at Roscoff with Special Reference t othe Benthic Infauna. <i>Marine Ecology – Progress Series</i> 2: 207-212.
22 23 24 25	Jensen, A. S., and G. K. Silber. 2003. Large Whale Ship Strike Database. Technical Memorandum NMFS-OPR-25. 37pp. As Cited in: NOAA. Undated. Large Whale Ship Strikes Relative to Vessel Speed. Unpublished White Paper. Available at: http://www.nmfs.noaa.gov/pr/pdfs/shipstrike/s_speed.pdf . (Accessed April 9, 2008).
26 27 28 29 30	Jewett, S. C., and T. A. Dean. 1997. Effects of the Exxon Valdez Oil Spill on Eelgrass Communities in Prince William Sound, Alaska 1990-1995. Restoration Project 95106, Exxon Valdez Oil Spill Restoration Project Final Report. Available at: http://www.osti.gov/energycitiations/product/biblio.jsp?osti_id=572354 . (Accessed: 21 April 2008).
31 32	Jordan, R.E., and J.R. Payne. 1980. Fate and Weathering of Petroleum Spills in the Marine Environment. Ann Arbor Science, Ann Arbor, MI. 174 pp.
33 34	Keane, K. 2008. Keane Biological Consulting, personal communication with R. Thompson of SAIC. 21 February.
35	2007. Keane Biological Consulting, personal communication. 2007.



1 2	Leatherwood, S. and R.R. Reeves. 1983. <i>Handbook of Whales and Dolphins</i> . Sierra Club Books, San Francisco, CA, 302pp.
3 4 5	Los Angeles, City of. 2006. L.A. CEQA Thresholds Guide: Your Resource for Preparing CEQA Analyses in Los Angeles. Prepared by the City of Los Angeles. Available at: http://www.cityofla.org/EAD/EADWeb-AQD/thresholdsguide.htm .
6 7 8	Los Angeles, City of, California Department of Fish and Game, U.S. Fish and Wildlife Service, and U.S. Army Corps of Engineers. 2006. California Least Tern Nesting Site Memorandum of Agreement (MOA). Harbor Department Agreement 2474.
9 10 11	Los Angeles County, Department of Regional Planning. 2005. General Plan Update Program, Supplemental Information, Significant Ecological Areas (SEAs). Available at: http://planning.co.la.ca.us/gp_update/drp_gp_supp_info.htm .
12 13	Los Angeles Harbor Department (LAHD). 2004a. Third Amendment to Agreement No. 1905 to Amend Exhibit C (Inner Harbor Areas) of the Bolsa Chica Mitigation Agreement of 1996. January 16.
14 15	1999. Pier 400 Container Terminal and Transportation Corridor Project. Draft Supplemental Environmental Impact Report. SCN 98031135. ADP No. 980107-003. January.
16 17 18	Los Angeles Regional Water Quality Control Board (LARWQCB). 1994. Water Quality Control Plan, Los Angeles Region. Basin Plan for the Coastal watersheds of Los Angeles and Ventura Counties.
19 20	MBC Applied Environmental Sciences (MBC). 1984. Outer Long Beach Harbor-Queensway Bay Biological Baseline Survey. Prepared for Port of Long Beach.
21 22	MEC Analytical Systems, Inc (MEC). 1999. Port of Los Angeles Special Study. Prepared for Port of Los Angeles. August.
23 24	1988. Biological Baseline and Ecological Evaluation of Existing Habitats in Los Angeles Harbor and Adjacent Waters. Final Report. Prepared for Port of Los Angeles.
25 26	MEC and Associates. 2002. Final Ports of Long Beach and Los Angeles Year 2000 Biological Baseline Study of San Pedro Bay. Prepared for Port of Long Beach and Port of Los Angeles.
27 28	Miller, K. A. 2006. Watch for <i>Sargassum filicinum</i> Potential Invasive Seaweed new to California! University Herbarium, University of California at Berkeley.
29 30 31	National Marine Fisheries Service (NMFS). 2008a. Blue Whale (<i>Balaenoptera musculus</i>). Office of Protected Resources, NOAA Fisheries. Available at: http://nmfs.noaa.gov/pr/species/mammals/cetaceans/bluewhale.htm . (Accessed: 21 April 2008).



1 2	. 2005a. Pacific Energy Pier 400 Project Noise Study – August 2005. Navcon Engineering Report No. 51513-1. Prepared for SPEC Services, Fountain Valley, CA.
3	2005b. Pacific Energy Pier 400 Project Noise Monitoring Survey – August 2005. Navcon
4	Engineering Report No. 51513. Prepared for SPEC Services, Fountain Valley, CA.
5	Okada, M. 2001. Summary of Research Project Results under JSPS FY2001 "Research for the Future
6	Program". Evaluation and Restoration of the Effects of Oil Pollution on Coastal Ecosystem.
7	Available at: http://www.jsps.go.jp/j-rftf/saishu/h13e/e_f17_e.html . (Accessed: 21 April 2008).
8	Patten, M. A., G. McCaskie, and P. Unitt. 2003. Birds of the Salton Sea, Status, Biogeography, and
9	Ecology. University of California Press, Berkeley and Los Angeles.
10	Science Applications International Corporation (SAIC). 2007. 29 November Reconnaissance Site Visit
11	and Field Notes.
12	2004. February Field Notes.
13	Science Applications International Corporation and MEC Analytical Systems, Inc. (SAIC and MEC).
14	1997. Biological Baseline Study of Selected Areas of Long Beach Harbor. Final Report.
15	Submitted to Port of Long Beach. Contract No. HD-5394.
16	Shuford, W. D., and D. P. Craig. 2002. Status Assessment and Conservation Recommendations for the
17	Caspian Tern (Sterna Caspia) in North America. U.S. Department of the Interior, Fish and
18	Wildlife Service, Portland, OR.
19	Soule, D., and M. Oguri (editors). 1979. Marine Studies of San Pedro Bay, California. Part 16,
20	Ecological Changes in Outer Los Angeles-Long Beach Harbor Following Initiation of Secondary
21	Waste Treatment and Cessation of Fish Cannery Waste Effluent. Prepared for Allan Hancock
22	Foundation and Office of Sea Grant Program, University of Southern California, Los Angeles.
23	. 1976. Marine Studies of San Pedro Bay, California. Part XIV, Environmental Investigations
24	and Analysis, Los Angeles-Long Beach Harbors 1973-1976. Final report to the U.S. army Corps
25	of Engineers, Los Angeles District. Prepared for Allan Hancock Foundation and Office of Sea Grant Program, University of Southern California, Los Angeles.
26	Grant Program, University of Southern Camornia, Los Angeles.
27	Stinson, M. L. 1984. Biology of Sea Turtles in San Diego Bay, California, and in Northeastern Pacific
28	Ocean. Masters Thesis, San Diego State University, San Diego.
29	United States Army Corps of Engineers (USACE). 1990. Endangered Species Act Biological
30	Assessment. Los Angeles – Long Beach Harbors Channel Improvement and Landfill
31	Development Feasibility Study and DA permit EIS/EIR.
32	. 1985. Final Programmatic Environmental Impact Report/Environmental Impact Statement for
33	Landfill Development and Channel Improvements. Volume I—Master Plan. State
34	Clearinghouse No. 82120209/82120210.

1 2 3	United States Army Corps of Engineers and Los Angeles Harbor Department (USACE and LAHD). 2000. Port of Los Angeles Channel Deepening Supplemental EIS/EIR. Prepared with the assistance of Science Applications International Corporation.
4 5 6	1992. Final Environmental Impact Statement/Environmental Impact Report for the Deep Navigation Improvements, Los Angeles and Long Beach Harbors, San Pedro Bay, California. September.
7 8	1984. Appendices for Los Angeles/Long Beach Harbor Channel Improvements and Landfill Development.
9 10	1980. Los Angeles Harbor Deepening Project Final Environmental Impact Report/Environmental Impact Statement.
11 12	United States Coast Guard (USCG). 1998. Implementation of the National Invasive Species Act of 1996 (NISA). Notice of Proposed Rulemaking. <i>Federal Register</i> 63:17782–17792.
13 14 15 16	U.S. Fish and Wildlife Service (USFWS) 2008. Threatened and Endangered Wildlife and plants; 12-Month Petition Findings and Proposed Rule to Remove the Brown Pelican (Pelecanus occidentalis) From the Federal List of Endangered and Threatened Wildlife; Proposed Rule. Federal Register 73(34): 9407-9433.
17 18 19	2005. Endangered and Threatened Wildlife and Plants; Designation of Critical Habitat for the Pacific Coast Population of the Western Snowy Plover; Final Rule. <i>Federal Register</i> 70(188): 56969-57030.
20 21 22	1993. Endangered and Threatened Wildlife and Plants; Determination of Threatened Status for the Pacific Coast Population of the Western Snowy Plover. <i>Federal Register</i> 58(42): 12864-12874.
23	1992. Biological Opinion on Los Angeles Harbor Development Project (1-6-92-F-25).
24 25	Vagle, S. 2003. On the Impacts of Underwater Pile-Driving Noise on Marine Life. Ocean Science and Productivity Division, Institute of Ocean Sciences, DFO/Pacific.
26	3.4 Cultural Resources
27 28	Baker & O'Brien. 2007. Southern California Crude Oil Outlook, 2007 – 2040. Prepared for Plains All American Pipeline, L.P., August 30.
29 30	Bean, Lowell John, and Charles R. Smith. 1978. "Gabrieliño." Handbook of North American Indians, Vol. 8: California: 538-549. R.F. Heizer, Ed. Washington, D.C.: Smithsonian Institution.

1	Beck, Warren A., and Ynez D. Haase. 1974. Historical Atlas of California. Norman, Oklahoma: University of Oklahoma Press.
3	Clewlow, C. William Jr. 1974. Preliminary Report of the Potential Impact on Archaeological Resources
4 5	of the Proposed Gas Transmission Pipeline from Los Angeles Harbor to Yorba Linda- Southern California Gas. Co. Environmental Analysis.
6	Cowan, Robert G. Ranchos of California. 1977. Los Angeles: Historical Society of Southern California
7	Dillon, Brian D. 1994. Alameda District Plan, Los Angeles, California: Prehistoric and Early Historic
8 9	Archaeological Research. Environmental Impact Report. Pacific Palisades, California: Greenwood and Associates.
10 11 12	Environmental Engineering & Contracting, Inc. (EEC). 1999. Report, Subsurface Environmental Investigation at Ultramar Refinery and Air Products Hydrogen Plant. Prepared for Ultramar, Inc. July 27.
13 14	Govean, Fran and Beth Padon. 1992. Cultural/Scientific Resource Assessment B Street Realignment Project, Port of Los Angeles, Los Angeles County, California. LSA Associates.
15 16	Hector, Susan M., William R. Manley, and Martin Rosen. 1994. Historic and Archaeological Resources Protection Plan (HARP) for Naval Station (NAVSTA) Long Beach.
17 18	Horne, Melinda. 2002. Highway Project to Construct an Elevated Expressway Between the Schuyler Heim Bridge and Alameda Street. Caltrans District 7.
19 20 21	Jones & Stokes. 2001. Architectural Survey and Evaluation of the Historic Union Oil Termination (Berths 148-151), Port of Los Angeles, Los Angeles County, California. Prepared for the Port of Los Angeles.
22 23	2000a. Draft Evaluation Report for Berths 104, 108-109, 115, and 118-120, Port of Los Angeles, Los Angeles County, California. Prepared for the Port of Los Angeles.
24	2000b. Final Evaluation Report for the Historic United Fruit Company Terminal and the Port
25 26	Café, Berth 147, Port of Los Angeles, Los Angeles County, California. Prepared for the Port of Los Angeles.
27 28	King, C.D. 1992 Archaeological Assessment for the Anaheim Street Viaduct Replacement Project, San Pedro, CA. Topanga Anthropological Consultants.
29	. 1981. "The Evolution of Chumash Society: A Comparative Study of Artifacts Used in Social
30 31	System Maintenance in the Santa Barbara Channel Region Before A.D. 1804." Ph.D. dissertation, Department of Anthropology, University of California, Davis.

1 2	Company, Ltd.
3	Lander, Bruce. 1997. Report of Findings, Class I and III Historic Architectural, Archaeological, and
4	Paleontological Surveys, Terminal Island Treatment Plan Advanced Wastewater Treatment
5	Facility Phase I Distribution Pipeline, Los Angeles Harbor Area, Los Angeles, California. Paleo
6	Environmental Associates, Inc. and Greenwood and Associates.
Ü	Zir vironinentar i issociates, inc. and Green wood and i issociates.
7	Los Angeles, City of. 2006. L.A. CEQA Thresholds Guide: Your Resource for Preparing CEQA
8	Analyses in Los Angeles. Prepared by the City of Los Angeles. Available at:
9	http://www.cityofla.org/EAD/EADWeb-AQD/thresholdsguide.htm.
10	2001. Conservation Element of City of Los Angeles General Plan. Adopted in September
11	2001.
12	Los Angeles Harbor Department (LAHD). 1997. West Basin Transportation Improvements Program
13	EIR. Prepared by the Environmental Management Division with assistance from Science
14	Applications International Corporation.
15	Maki, M. 2000. Phase I Archaeological Investigation of Limited Areas within the Los Angeles
16	Department of Water & Power's Harbor, Scattergood & Valley Generating Stations, Los Angeles
17	County. Conejo Archaeological Consultants.
18	Matson, C. H., Ed. 1920. Handbook of World Trade: Los Angeles, U.S.A. Los Angeles: World
19	Commerce Bureau.
20	McKenna, Jeannette. 1995. Cultural Resources Investigation for the Proposed Banning's Landing
21	Waterfront Access and Office Development Project Area, Port of Los Angeles, Wilmington, Los
22	Angeles County, CA.
23	Moratto, Michael J. 1984. California Archaeology. Orlando, Florida: Academic Press, Inc.
0.4	Native American Heritage Commission (NAHC). 2004. Sacred Land File Record Search for the Pacific
24	Energy Project, Port of Los Angeles. Prepared for Science Applications International
25	Corporation.
26	Corporation.
27	Powers, J.D. 2004. Los Angeles County Natural History Museum. Personal communication.
28	Queenan, Charles F. 1986. The Port of Los Angeles: From Wilderness to World Port. Los Angeles: Los
29	Angeles Harbor Department.
30	San Buenaventura Research Associates. 1992. Section 106 Historic Resources Analysis, United Fruit
31	Company, Berth 147, Port of Los Angeles. Prepared for Shaefer Dixon Associates.

1 2	Shettle, M.L. 2003. "Historic California Posts – Naval Air Station, Terminal Island." July 27. http://www.militarymuseum.org/NASTeminalIsland.html
3	South Central Coast Information Center (SCCIC), California Historical Resources Information System.
4	2004. Pacific Energy Crude Oil Marine Terminal, Storage Terminal, and Pipelines Project
5	Archaeological Records Search. Letter dated October 25, 2004 prepared for Science Applications
6	International Corporation. SCCIC #4765.2238.Southern California Associated Governments
7	(SCAG). 2004. Regional Transportation Guide.
8	United States Army Corps of Engineers and Los Angeles Harbor Department (USACE and LAHD).
9	2000. Port of Los Angeles Channel Deepening Project, Final Supplemental Environmental
10	Impact Statement/Supplemental Environmental Impact Report. State Clearinghouse No.
11	99091029.
12	1992. Final Environmental Impact Statement/Environmental Impact Report for the Deep
13	Navigation Improvements, Los Angeles and Long Beach Harbors, San Pedro Bay, California.
14	September.
15	1984. Final Environmental Impact Statement/Environmental Impact Report for the Los
16	Angeles/Long Beach Harbor Channel Improvements and Landfill Development.
17	United States Department of Labor and Commerce (USDLC). 1908. San Pedro Nautical Map circa
18	1908.
19	United States Geological Survey (USGS). 1896. Redondo 15' Series Quadrangle Map. South Central
20 21	Coast Information Center, California Historical Resources Information System, California State, Fullerton.
22 23	Wallace, William J. 1955. "A Suggested Chronology for Southern California Coastal Archaeology." Southwest Journal of Anthropology 11(3).
24	Warren, C.N. 1968. "Cultural Tradition and Ecological Adaptation on the Southern California Coast."
25	Archaic Prehistory in the Western United States. Portales: Eastern New Mexico University
26	Contributions in Anthropology. Volume 1(3):1-14. C. Irwin-Williams, Ed.
27	Weil, Edward. 1981. Cultural Resource Evaluation of Two Development Areas Within the Port of Los
28	Angeles.
29	Weinman, Lois J. and E. Gary Stickel. 1978. Los Angeles-Long Beach Harbor Areas Cultural Resource
30	Survey. Prepared for the United States Army Corps of Engineers, Los Angeles District.
31	Wlodarski, Robert. 1999. A Phase I Archaeological Study for the Chadwick School Expansion Project
32 33	(Conditional Use Permit), 26000 South Academy Drive Project, Palos Verdes Peninsula, Los Angeles County.

1	1992. The Results of a Phase 1 Archaeological Study for the Proposed Alameda Transportation Corridor, Los Angeles County. H.E.A.R.T.
3	3.5 Geology
4 5 6	Allen, D.R. 1973. Subsidence, Rebound, and Surface Strain Associated with Oil-Producing Operations, Long Beach, California. In <i>Geology, Seismicity, and Environmental Impact</i> , Association of Engineering Geologists Special Publication.
7 8	Applied Fluids Engineering, Inc. 2005. <i>Tsunami Hazards Facing Pier 400</i> . Prepared for Pacific Energy Partners, L.P., June 12.
9 10	Baker & O'Brien. 2007. Southern California Crude Oil Outlook, 2007 – 2040. Prepared for Plains All American Pipeline, L.P., August 30.
11 12 13	Baher, S., Fuis, G., Normark, W.R., and Sliter, R. 2003. <i>Estimating Earthquake Hazards in the San Pedro Shelf Region, Southern California</i> . Presented at the American Geophysical Union, Fall Meeting 2003, Abstract #S52H-07.
14 15	Blake, T.F. 2000. Computer Program for Estimating Peak Horizontal Acceleration from 3-D Fault Sources, User's Manual. EQFAULT, Version 3.00b.
16 17	Borrero, J.C., Dolan, J.F., and Synolakis, C.E. 2001. <i>Tsunamis Within the Eastern Santa Barbara Channel</i> . Geophysical Research Letters, Vol. 28, No. 4, pages 643-646.
18 19	Borrero, J., Eskijian, M., Moore, J.E., and Synolakis, C. 2005a. <i>The Cost of Tsunamis in US Ports</i> . Pacific Maritime, Volume 23, No. 4, pages 20-21. April.
20 21	Borrero, J., C. Sungbin, J.E. Moore, H.W. Richardson, and C. Synolakis. 2005b. Could it Happen Here? Civil Engineering. April.
22 23 24	Bryant, M.E. 1987. "Emergent Terraces and Quaternary Tectonics, Palos Verdes Peninsula, California." Geology of the Palos Verdes Peninsula and San Pedro Bay. SEPM, Pacific Section, Vol. and Guidebook. Fischer, editor.
25 26	California Department of Conservation, Division of Oil, Gas and Geothermal Resources. 2002. 2001 Annual Report of the State Oil and Gas Supervisor. Publication No. PR06.
27 28	California Division of Mines and Geology (CDMG). 1994. Mineral Land Classification of Portland Cement Concrete Aggregate in Ventura, Los Angeles, and Orange Counties, California, Part II:

California Energy Commission (CEC). 2005a. An Assessment of California's Petroleum Infrastructure Needs. Staff Report CEC-600-2005-009. April.

Los Angeles County. OFR 94-14, Scale 1:100,000.

28

29

30

31

1 2 3	California State Lands Commission (CSLC). 2006. The Marine Oil Terminal Engineering and Maintenance Standards (MOTEMS). http://www.slc.ca.gov/Division_Pages/MFD/MOTEMS/MOTEMS.htm
4 5 6 7	2004a. Notice of Proposed Rulemaking, by California State Lands Commission, Regarding the 2001 California Building Code, California Code of Regulations, Title 24, Part 2, Marine Oil Terminals, Chapter 31F. http://www.slc.ca.gov/Division_Pages/MFD/MOTEMS/NOPR5-17-2004.doc .
8	2004b. Summary of API Standards Applicable to Section 2570, Title 2, Division 3, Chapter 1, Article 5.5, California Code of Regulations.
10 11	City of Long Beach. 2006. A Subsidence Story, City of Long Beach, California. In City of Long Beach. CA Gas & Oil. Available at: http://www.longbeach.gov/oil/subsidence/subsidence_story.asp.
12 13 14	Dames & Moore. 1993. Geotechnical Investigation, Proposed Vapor Control System, Texaco Long Beach Terminal, Long Beach, California. Prepared for Texaco Refining and Marketing, Inc., February 19.
15 16 17	Davis, J.F., J.H. Bennett, G.A. Borchardt, J.E. Kahle, S.J. Rice, and M.A. Silva. 1982. <i>Earthquake Planning Scenario for a Magnitude 8.3 Earthquake on the San Andreas Fault in Southern California</i> . Prepared for California Division of Mines and Geology. Special Publication 60.
18 19	Earth Mechanics, Inc. (EMI). 2001. Final Ground Motion and Fault Study Report, West Basin, Port of Los Angeles, San Pedro, California. Prepared for the Port of Los Angeles, April 27.
20 21 22 23	Edwards, B.D., Catchings, R.D., Hildenbrand, T.G., Miller, M., Ponti, D.J., and Wolf, S. 2001. Quaternary Sedimentary Structure of the Southwestern Los Angeles Basin Region. Presented at the Cordilleran Section – 97 th Annual Meeting, and Pacific Section, American Association of Petroleum Geologists, April 9-11.
24 25 26 27	Fischer, P.J., Rudat, J.H., Patterson, R.H., Darrow, A.C., and Simila, G. 1987. <i>The Palos Verdes Fault Zone: Onshore to Offshore</i> . In "Geology of the Palos Verdes Peninsula and San Pedro Bay", Field Trip Guidebook published by the Pacific Section Society of Economic Paleontologists and Mineralogists and American Association of Petroleum Geologists.
28 29 30	Fisher, M.A., Normark, W.R., Langenheim, V.E., Calvert, A.J., and Sliter, R. 2004. <i>The Offshore Palos Verdes Fault Zone near San Pedro, Southern California</i> . Bulletin of the Seismological Society of America. Vol. 94, No. 2, pp. 506-530, April.
31 32	Fugro West, Inc. 2004. Port of Los Angeles Geotechnical Design Studies. http://www.fugrowest.com/projects/bydiscipline/geotech/selected/POLA/html/pola.html .
33 34	Greensfelder, R.W. 1974. <i>Maximum Credible Rock Acceleration from Earthquakes in California</i> , California Division of Mines and Geology, Map Sheet 23.

1 2 3	Guptill, P.D. and Heath, G.H. 1981. Surface Faulting Along the Newport-Inglewood Zone of Deformation, in California Geology, v. 34, No. 7, California Division of Mines and Geology. http://www.johnmartin.com/earthquakes/eqpapers/00000049.htm .
4 5	Hagner, Dennis. 2006. Environmental Supervisor, Los Angeles Harbor Department. Personal communication.
6 7	Houston, J.R. 1980. Type 19 Flood Insurance Study: Tsunami Predictions for Southern California: U.S. Army Corps of Engineers Waterways Experiment Station Technical Report HL-80-18, 172 p.
8	Jahns, R. H. 1954. <i>Geology of Southern California</i> . California Division of Mines and Geology, Bulletin 170.
10 11 12 13	Kennedy, G.L. 1975. "Paleontologic Record of Areas Adjacent to the Los Angeles and Long Beach Harbors, Los Angeles County, California." <i>Marine Studies of San Pedro Bay, California (Pt. 9, Paleontology)</i> . D.F. Soule and M. Oguri (Editors). Allan Hancock Foundation and Office of Sea Grant Programs, University of Southern California.
14 15	Legg, M. R., Borrero, J.C., and Synolakis, C.E. 2004. Tsunami Hazards Associated with the Catalina Fault in Southern California. Earthquake Spectra Volume 20, No. 3, Pages 1-34, August 2004.
16 17	2003. Tsunami Generation from the Santa Catalina Island Restraining Bend Offshore of Los Angeles, California. Geophysical Research Abstracts, Vol. 5, 08028.
18 19 20	Los Angeles, City of. 2006. L.A. CEQA Thresholds Guide: Your Resource for Preparing CEQA Analyses in Los Angeles. Prepared by the City of Los Angeles. Available at: http://www.cityofla.org/EAD/EADWeb-AQD/thresholdsguide.htm .
21 22	2001a. Conservation Element of the City of Los Angeles General Plan. Adopted September 2001.
23	2002e. Building Code, International Code Council.
24	1996a. Safety Element of the City of Los Angeles General Plan. November.
25 26 27	Mayuga, M.N. 1970. "Geology and Development of California's Giant – Wilmington Oil Field." Geology of Giant Petroleum Fields, American Association of Petroleum Geologists Memoir. Volume 14. pp. 158-184.
28 29	McNeilan, T.W., Rockwell, T.K., and Resnick, G.S. 1996. Journal of Geophysical Research, Vol. 101, No. B4, pages 8317-8334, April 10.
30 31	Moffatt and Nichol. 2007. Tsunami Hazard Assessment for the Ports of Long Beach and Los Angeles. Final Report prepared for Port of Long Beach, April.

1	Morgan, Captain James.	2006.	Chief Port Pilot,	Port of Los A	Angeles, J	une.

- National Geophysical Data Center, NOAA, U.S. Department of Commerce. 1993. *Tsunamis Affecting the West Coast of the United States 1806 to 1992*. Doc. No. 29.
- 4 National Oceanic and Atmospheric Administration (NOAA). 2005. Center for Operational
- 5 Oceanographic Products and Services (CO-OPS), Station Information for Los Angeles, CA.
- Ninyo & Moore. 1992. Geologic, Geotechnical, and Hydrologic Conditions, B Street Realignment Project Environmental Impact Report.
- Poland, J.F., and A.M. Piper. 1956. *Groundwater Geology of the Coastal Zone Long Beach-Santa Ana Area, California*. U.S. Geological Survey Water-Supply Paper No. 1109.
- Pyke, R. 1990. *Liquefaction Potential of Hydraulic Fills An Update*, in "Proceedings of the POLA Seismic Workshop on Seismic Engineering." 21-23 March, 1990, San Pedro, California.
- Port of Long Beach. 2004. Long Beach LNG Import Project, Draft Environmental Impact Statement/Environmental Impact Report.
- Synolakis, C. 2003. Tsunami and Seiche. Earthquake Engineering Handbook, Chapter 9. CRC Press.
- Synolakis, C.E., McCarthy, D., Titov, V.V., and Borrero, J. 1997. Evaluating the Tsunami Risk in
- 16 California. In California and the World Ocean '97 Proceedings of the Conference, American
- Society of Civil Engineers, 24-27 March, San Diego, California.
- Tinsley, J.C., and T.L. Youd. 1985. Liquefaction-Related Ground Failure. In J.I. Ziony (ed.), Evaluating
- Earthquake Hazards in the Los Angeles Region—an Earth-Science Perspective. U.S. Geological
- Survey Professional Paper 1360, pp. 434-436.
- Toppozada, T.R., J.H. Bennett, G. Borchardt, R. Saul, and J.F. Davis. 1988. Planning Scenario for a
- 22 Major Earthquake on the Newport-Inglewood Fault Zone. California Division of Mines and
- 23 Geology Special Publication 99.
- United States Geological Survey/Caltech. 1994. Southern California Seismographic Network, Weekly Earthquake Report for Southern California. January 20.
- 26 _____ . 1992. Southern California Seismographic Network, Weekly Earthquake Report for Southern California. July 2.
- United States Army Corps of Engineers and Los Angeles Harbor Department (USACE and LAHD).
- 1992. Final Environmental Impact Statement/Environmental Impact Report for the Deep
- Navigation Improvements, Los Angeles and Long Beach Harbors, San Pedro Bay, California.
- 31 September.

1 2 3	California:	California Earthquake Probabilities (WGCEP). 1995. "Seismic Hazards in Southern Probable Earthquakes, 1994 to 2024." <i>Seismological Society of America Bulletin</i> . Pp. 379-439.
4 5		IcCulloh, J.E. Schoellhamer, and J.G. Vedder. 1965. <i>Geology of the Los Angeles</i> Geological Survey Professional Paper 420-A.
6 7	Yin, P. 2006. P.E., communica	Senior Structural Engineer, Los Angeles Harbor Department. Personal ion. May.
8	3.6	Ground Transportation and Circulation
9 10 11	Analyses in	7. 2006. L.A. CEQA Thresholds Guide: Your Resource for Preparing CEQA Los Angeles. Prepared by the City of Los Angeles. Available at: https://exityofla.org/EAD/EADWeb-AQD/thresholdsguide.htm .
12 13	•	Metropolitan Transportation Authority (LACMTA). 2002. Congestion t Program for Los Angeles County. Adopted June 2002.
14 15 16	Revised Au	ment of Transportation (LADOT). 2003. Traffic Study Policies and Procedures. gust 2003.Meyer, Mohaddes Associates, Inc (MMA). 2004. Port of Los Angeles insportation Study. April.
17 18	•	Department (LAHD). 2007. Port of Los Angeles TraPac DEIR/DEIS. Traffic Appendix. May.
19	2003. Por	t of Los Angeles Roadway Master Plan.
20 21	Transportation Rese Washington	arch Board (TRB). 2000. Highway Capacity Manual. National Research Council, D.C.
22	1980. Tra	nsportation Circular No. 212, Interim Materials on Highway Capacity. January.
23 24 25 26	1992. Final	Corps of Engineers and Los Angeles Harbor Department (USACE and LAHD). Environmental Impact Statement/Environmental Impact Report for the Deep mprovements, Los Angeles and Long Beach Harbors, San Pedro Bay, California.
27	3.7	Groundwater and Soils
28 29 30		nt of Water Resources (CADWR). 1961. Bulletin No. 104, Planned Utilization of Water Basins of the Coastal Plain of Los Angeles County, Appendix A, Ground egy.

1 2 3	Environmental Engineering & Contracting, Inc. (EEC). 2003. Report, Second Quarter 2003, Groundwater Monitoring and Sampling at Wilmington Refinery and Hydrogen Air Products Facility. Prepared for Valero Wilmington Refinery, July 15.
4 5 6	2002. Report, First Quarter 2002, Groundwater Monitoring and Sampling at Wilmington Refinery and Hydrogen Air Products Facility. Prepared for Valero Wilmington Refinery, April 12.
7 8	1999. Report, Subsurface Environmental Investigation at Ultramar Refinery and Air Products Hydrogen Plant. Prepared for Ultramar, Inc., July 27.
9 10	Fugro West, Inc. 2004. Port of Los Angeles Geotechnical Design Studies. http://www.fugrowest.com/projects/bydiscipline/geotech/selected/POLA/html/pola.html .
11 12 13	Los Angeles, City of. 2006. L.A. CEQA Thresholds Guide: Your Resource for Preparing CEQA Analyses in Los Angeles. Prepared by the City of Los Angeles. Available at: http://www.cityofla.org/EAD/EADWeb-AQD/thresholdsguide.htm .
14 15	Regional Water Quality Control Board (RWQCB). 1994. Water Quality Control Plan, Los Angeles Region. Basin Plan for the Coastal watersheds of Los Angeles and Ventura Counties.
16 17 18	Tetra Tech. 2007. Preliminary Review of Environmental and Geological Conditions in the Vicinity of the Proposed Pacific Energy Pipeline. Letter Report submitted to Ken Ragland, Los Angeles Harbor Department.
19 20 21	The Source Group, Inc. 2003. Quarterly Groundwater Monitoring and Product Removal Report, First Quarter 2003, Ultramar Marine Terminal, 961 La Paloma Avenue, Wilmington, California. Prepared for Ultramar, Inc., April 14.
22 23 24 25	United States Army Corps of Engineers and Los Angeles Harbor Department (USACE and LAHD). 1992. Final Environmental Impact Statement/Environmental Impact Report for the Deep Navigation Improvements, Los Angeles and Long Beach Harbors, San Pedro Bay, California. September.
26 27	United States Environmental Protection Agency (U.S. EPA) 2007. <i>Preliminary Remediation Goals</i> . http://www.epa.gov/region09/waste/sfund/prg/index.html .
28	3.8 Land Use
29 30	Baker & O'Brien. 2007. Southern California Crude Oil Outlook, 2007 – 2040. Prepared for Plains All American Pipeline, L.P., August 30.
31	Federal Bureau of Prisons. 2004. Available at: http://www.bop.gov/ . Accessed February.

California State Lands Commission (CSLC). 2004. Notice of Proposed Rulemaking, by California State 1 Lands Commission, Regarding the 2001 California Building Code, California Code of 2 Regulations, Title 24, Part 2, Marine Oil Terminals, Chapter 31F. 3 http://www.slc.ca.gov/Division Pages/MFD/MOTEMS/NOPR5-17-2004.doc. 4 Los Angeles County Metropolitan Transportation Authority (LACMTA). 2004. 2004 Congestion 5 Management Program for Los Angeles County. July. 6 Los Angeles, City of. 2006. L.A. CEQA Thresholds Guide: Your Resource for Preparing CEQA 7 Analyses in Los Angeles. Prepared by the City of Los Angeles. Available at: 8 http://www.cityofla.org/EAD/EADWeb-AQD/thresholdsguide.htm. 9 . 2000. Planning and Zoning Code, Section 12.20. "M3" Heavy Industrial Zone. 10 . 1999a. San Pedro Community Plan, A Part of the General Plans - City of Los Angeles. 11 . 1999b. Wilmington-Harbor City Community Plan, A Part of the General Plans - City of Los 12 Angeles. 13 . 1982. Port of Los Angeles Plan, an Element of the City of Los Angeles General Plan. 14 September 28. 15 Los Angeles County, Department of Regional Planning. 2005. General Plan Update Program, 16 Supplemental Information, Significant Ecological Areas (SEAs). Available at: 17 http://planning.co.la.ca.us/spGPsea.htm. 18 Los Angeles Harbor Department (LAHD). 2006. Port Master Plan with Amendments. Los Angeles, 19 California. Passed initially in 1979; revised February 2006. 20 Ports of Los Angeles and Long Beach. 2006. Final 2006 San Pedro Bay Ports Clean Air Action Plan 21 (CAAP). 22 Southern California Association of Governments. 2004. Final 2004 Regional Transportation Plan: 23 Amendment #3. Los Angeles, California. Amended June 7, 2007. 24 Southern California Association of Governments. 2007. Preliminary Draft Regional Comprehensive 25 Plan. Los Angeles, California. November 1, 2007 26 United States Census Bureau. 2000a. 2000 Census of Population and Housing. Summary Tape (STF) 27 File 3. Washington, D.C.: U.S. Department of Commerce, Economics and Statistics 28 Administration. 29 . 2000b. Census 2000 Summary File 1—(SF1) 100 Percent Data. Table P1, Total Population; 30 Table H1, Housing Units. Washington, D.C.: U.S. Department of Commerce, Economics and 31 Statistics Administration. Available on-line at: http://www.factfinder.census.gov. 32

- United States Army Corps of Engineers and Los Angeles Harbor Department (USACE and LAHD). 1
 - 1992. Final Environmental Impact Statement/Environmental Impact Report for the Deep
- Navigation Improvements, Los Angeles and Long Beach Harbors, San Pedro Bay, California. 3
- September. 4

2

5

Marine Transportation 3.9

- Baker & O'Brien. 2007. Southern California Crude Oil Outlook, 2007 2040. Prepared for Plains All 6 American Pipeline, L.P., August 30. 7
- Etkin, D.S. 2001. Analysis of Oil Spill Trends in the United States and Worldwide. Presentation at the 8 2001 International Oil Spill Conference. 9
- Federal Emergency Management Agency (FEMA). 1989. Handbook of Chemical Hazards Analysis 10 Procedures. 11
- Harbor Safety Committee. 2004. Harbor Safety Plan. Latest update June 2004. Available at: 12
- http://www.mxsocal.org/hspintro.htm. 13
- Harbor Safety Committee. 2007. Harbor Safety Plan. Latest update July 2007. Web 30 site: 14
- http://www.mxsocal.org/harbor-safety-and-security.aspx. 15
- Los Angeles, City of. 2006. L.A. CEQA Thresholds Guide: Your Resource for Preparing CEQA 16
- Analyses in Los Angeles. Prepared by the City of Los Angeles. Available at: 17
- http://www.cityofla.org/EAD/EADWeb-AQD/thresholdsguide.htm. 18
- Los Angeles Harbor Department (LAHD). 2008. Facts & Figures Port at a Glance. 19
- http://www.portoflosangeles.org/factsfigures Portataglance.htm 20
- . 2007. Draft Environmental Impact Statement/Environmental Impact Report (EIS/EIR) for the 21
- Berth 136-147 [TraPac] Container Terminal Project. 22
- . 2004b. Available at: http://www.portoflosangeles.org. 23
- . 2004c. Port-wide Baseline Air Emissions Inventory. Final Draft. June. 24
- Marine Exchange of Southern California (Marine Exchange). 2004. VTS News Release, Marine 25
- Exchange Reports Increased Vessel Traffic at Los Angeles/Long Beach Harbor in 2003. January 26
- 27 12.
- MIT. 1998. Ship Transit Risk. Prepared in collaboration with the Marine Policy Center (MPC) of the 28
- Woods Hole Oceanographic Institution (WHOI). 29

1	Morgan J. 2004. Personal communication with Captain J. Morgan of Los Angeles Pilots. October 21, 2004.
3	National Oceanic and Atmospheric Administration (NOAA). 2003. NOAA Nautical Chart #18749, San Pedro Bay.
5	United States Naval Academy. 1999. Analysis of U.S. Coast Guard Accident Data. August 10.
6	United States Army Corps of Engineers (USACE). 2000. Port of Los Angeles Channel Deepening
7 8	Project, Final Supplemental Environmental Impact Statement/Supplemental Environmental Impact Report. State Clearinghouse No. 99091029.
9 10	. 1992. Deep Draft Navigation Improvements, Los Angeles and Long Beach Harbors, San Pedro Bay, California. FEIS/EIR. SCH#202087101408. September.
11 12	United States Army Corps of Engineers and Los Angeles Harbor Department (USACE and LAHD). 1992. Final Environmental Impact Statement/Environmental Impact Report for the Deep
13 14	Navigation Improvements, Los Angeles and Long Beach Harbors, San Pedro Bay, California. September.
15	3.10 Noise
16 17 18	Air and Noise Logic, Inc. 2006. Port of Los Angeles Portwide Noise Study. Babisch, Wolfgang. 2006. Transportation noise and cardiovascular risk: Updated review and synthesis of epidemiological studies indicate that the evidence as increased. Noise and Health, 8.
19	2005. Noise and Health. Environmental Health Perspectives, 113 (1):14.
20 21	Baker & O'Brien. 2007. Southern California Crude Oil Outlook, 2007 – 2040. Prepared for Plains All American Pipeline, L.P., August 30.
22	California State Lands Commission (CSLC). 2004. Notice of Proposed Rulemaking, by California State
23	Lands Commission, Regarding the 2001 California Building Code, California Code of
24	Regulations, Title 24, Part 2, Marine Oil Terminals, Chapter 31F.
25	http://www.slc.ca.gov/Division_Pages/MFD/MOTEMS/NOPR5-17-2004.doc.
26	Department Of Transportation (DOT) 2006. Transit Noise And Vibration Impact Assessment (FTA-VA
27	90-1003-06). Office of Planning and Environment, Federal Transit Administration. May.
28	Federal Transit Authority (FTA). 2006. Transit Noise and Vibration Impact Assessment. May.
29	Illingworth & Rodkin, Inc, 2008. Memorandum: Supplementary Noise Monitoring Survey – POLA
30	Plains. Addressed to Andrew Nelson, SAIC. April 1, 2008.

1	Kawada, T. 2004. The effect of noise on the health of children. Journal Nippon Med. Sch. 71(1): 5-10.
2 3 4	Los Angeles, City of. 2006. L.A. CEQA Thresholds Guide: Your Resource for Preparing CEQA Analyses in Los Angeles. Prepared by the City of Los Angeles. Available at: http://www.cityofla.org/EAD/EADWeb-AQD/thresholdsguide.htm .
7	intp://www.enyona.org/Drub/Drub web 71QD/tillesholdsguide.html.
5 6	Navcon Engineering Network. 2005. Pacific Energy Pier 400 Project Noise Study – August 2005. Navcon Engineering Report No. 51513-1. Prepared for SPEC Services, Fountain Valley, CA.
7	Rodkin, R. 2007. Personal communication. (placeholder for true source)
8 9 10 11	United States Army Corps of Engineers and Los Angeles Harbor Department (USACE and LAHD). 1992. Final Environmental Impact Statement/Environmental Impact Report for the Deep Navigation Improvements, Los Angeles and Long Beach Harbors, San Pedro Bay, California. September.
12 13	U.S. Department of Transportation Federal Highway Administration (FHWA). 2006. Roadway Construction Noise Model. January.
14 15 16 17	van Kempen, E. E. M. M., Kruize, H., Goshuizen, H. C., Ameling, C. B., Staatsen, B. A. M., de Hollander, A. E. M. 2002. The Association between Noise Exposure and Blood Pressure and Ischemic Heart Disease: A Meta-analysis. Environmental Health Perspectives, Vol 110 No 3. March 2002.
18	3.11 Recreation
19 20	Christino, Reid. 2007. Manager of Operations and Training, Marine Exchange. Personal communication, November 19.
21 22	Gooding, Peter. 2008. Chief, Waterways Division, Los Angeles and Long Beach Harbors. Personal communication, March 27.
23 24	Los Angeles. (2007). [MAP]. Google Earth. Retrieved December 5, 2007, from http://www.earth.google.com .
25 26 27	Los Angeles, City of. 2006. L.A. CEQA Thresholds Guide: Your Resource for Preparing CEQA Analyses in Los Angeles. Prepared by the City of Los Angeles. Available at: http://www.cityofla.org/EAD/EADWeb-AQD/thresholdsguide.htm.
28 29	2004. Department of Recreation and Parks. Website available at: http://www.lacity.org/recandpark . Accessed: October 18.
30	1999a. San Pedro Community Plan, A Part of the General Plans - City of Los Angeles.

1 2	1999b. Wilmington-Harbor City Community Plan, A Part of the General Plans - City of Los Angeles.				
3	1995. Public Facilities and Services Element of the City of Los Angeles General Plan.				
4	Thomas Bros. Maps [®] . 2004. The Thomas Guide: Los Angeles and Ventura Counties.				
5 6 7 8	United States Army Corps of Engineers and Los Angeles Harbor Department (USACE and LAHD). 1992. Final Environmental Impact Statement/Environmental Impact Report for the Deep Navigation Improvements, Los Angeles and Long Beach Harbors, San Pedro Bay, California. September.				
9	3.12 Risk of Upset/Hazardous Materials				
10 11	ABSG Consulting Inc. 2004. Consequence Assessment Methods for Incidents Involving Releases from Liquefied Natural Gas Carriers. May.				
12 13	ABT Associates, 2003. "The Economic Impact of Nuclear Terrorist Attacks on Freight Transport System in an Age of Seaport Vulnerability," executive summary, April 30, 2003, p. 7.	ms			
14	American Petroleum Institute. 2002. Oil Spills in U.S. Navigable Waters 1991-2000. February 28, 2002	·•			
15 16	Aspen Environmental Group. 1996. <i>Pacific Pipeline Project, Final EIR/SEIS</i> . Volume I. Prepared for California Public Utilities Commission, USDA, Forest Service, Angeles National Forrest.	•			
17 18 19	Belke, J.C. 2000. Chemical Accident Risks in U.S. Industry – A Preliminary Analysis of Accident Risk Data from U.S. Hazardous Chemical Facilities. U.S. Environmental Protection Agency. Washington, DC. September.				
20 21 22	Beushausen, Rainer, Stefan Tornow, Harald Borchers, Keefe Murphy, Dr Jun Zhang. Transient Leak Detection In Crude Oil Pipelines. 2004. Proceedings of IPC 2004, International Pipeline Conference, October 4 - 8, 2004 Calgary, Alberta, Canada.				
23 24	Borrero, Ph.D., J., S. Cho, J.E. Moore II, Ph.D., H.W. Richardson, C. Synolakis, Ph.D. 2005. Could it Happen Here? Civil Engineering. April.				
25 26	Brookings Institution. 2002. Protecting the American Homeland; A Preliminary Analysis. Washington, DC.				
27 28	California Energy Commission (CEC). 2004. Information taken from the Web Site: http://www.energy.ca.gov/energypolicy/documents/2003-07-11_workshop/17 , May 2004.				

1	2005. Information taken from the Web site:
2	http://www.energy.ca.gov/lng/documents/long_beach/2005-08-05_CEC_LETTER_USCOASTGUARD.PDF
3	05_CEC_LETTER_05COA5TGOARD.TDF
4	California State Lands Commission (CSLC). 2007. Oil Spills from California Marine Terminals. Prepared
5	by Marc Chaderjian.
0	2004 Notice of Proposed Pulametring by Colifornia State Lands Commission Recording the
6 7	2004. Notice of Proposed Rulemaking, by California State Lands Commission, Regarding the 2001 California Building Code, California Code of Regulations, Title 24, Part 2, Marine Oil
8	Terminals, Chapter 31F. http://www.slc.ca.gov/Division_Pages/MFD/MOTEMS/NOPR5-17-
9	2004.doc.
0	California State Fire Marshal (CSFM). 1993. Hazardous Liquid Pipeline Risk Assessment.
1	Center for Chemical Process Safety (CCPS). 1989. Guidelines for Chemical Process Quantitative Risk
2	Analysis. New York: American Institute of Chemical Engineers.
3	Congressional Research Service (CRS). 2005. Port and Maritime Security: Background and Issues for
4	Congress. CRS Report RL31733.
5	2004. Port and Maritime Security: Potential for Terrorist Nuclear Attack Using Oil Tankers.
6	CRS Report RL31733.
7	Customs and Border Protection (CBP), Fact Sheet: Cargo Container Security—U.S. Customs and Border
8	Protection Reality, October 2004. As of November 6, 2005:
9	http://www.cbp.gov/linkhandler/cgov/newsroom/fact_sheets/2004/5percent_myth.ctt/5percent_m
20	yth.doc.
21	Curry, John. 2004. Los Angeles Port Police, July.
22	Energy Information Administration (EIA). 2005. Impact of Indian Ocean Tsunami on Energy Markets.
23	January 11, 2005.
24	Etkin, D.S. 2001. Analysis of Oil Spill Trends in the United States and Worldwide. Presentation at the
25	2001 International Oil Spill Conference.
26	Federal Emergency Management Agency (FEMA). 1989. Handbook of Chemical Hazards Analysis
27	Procedures.
28 29	International Maritime Organization (IMO). 1992. Guidelines for the Development of Shipboard Oil Pollution Emergency Plans.
	V
30	International Tanker Owners Pollution Federation Ltd (ITOPF). 2006. Oil Spill Statistics: 2005.

1	2005. Oil Spill Statistics: 2004.
2	2004. Oil Spill Statistics: 2003.
3	Lewis, John. 2002. Real Time Statistical Leak Detection on the RRP Crude Oil Network, Holland.
4	Proceedings of ICP02, International Pipeline Conference 2002, September 29 October 3, 2002,
5	Calgary, Alberta, Canada.
6	Littlejohn, Donna. 2006. Tanker Incident Ends Safely. Daily Breeze - Torrance, CA. July 8, 2006, page
7	A.3.
8	Moffatt and Nichol. 2007. Tsunami Hazard Assessment for the Ports of Long Beach and Los Angeles.
9	Final Report prepared for Port of Long Beach, April.
10	Los Angeles, City of. 2006. L.A. CEQA Thresholds Guide: Your Resource for Preparing CEQA
11	Analyses in Los Angeles. Prepared by the City of Los Angeles. Available at:
12	http://www.cityofla.org/EAD/EADWeb-AQD/thresholdsguide.htm.
13	Los Angeles Harbor Department (LAHD). 1983. Risk Management Plan with Amendments. Los
14	Angeles, California. November.
15	Marine Exchange of Southern California. 2006. Harbor Safety Plan. Available on the Internet at:
16	http://www.mxsocal.org/HARBOR-SAFETY-AND-SECURITY/HARBOR-SAFETY/Harbor-
17	<u>Safety-Plan.aspx</u> .
18	Marine Spill Response Corporation (MSRC). 2006. Information taken from the Web site:
19	http://www.msrc.org.
20	National Transportation Safety Board (NTSB). 2005. Supervisory Control and Data Acquisition
21	(SCADA) in Liquid Pipelines. NTSB Office of Railroad, Pipeline, and Hazardous Materials
22	Investigations Office of Research and Engineering NTSB/SS-05/02, PB2005-917005, Notation
23	7505A. Adopted November 29, 2005. Washington DC.
24	Office of Pipeline Safety (OPS). 2004. Hazardous Liquid Pipeline Accident Summary by Cause. Web
25	site: http://ops.dot.gov/stats.htm.
26	1990. 1970-1989 Pipeline Statistics. Available online at: http://ops.dot.gov/stats/DT98.htm.
27	Quest Consultants, Inc. 2005. Hazards Analysis of a Proposed LNG Import Terminal in the Port of Long
28	Beach, California. Prepared for the Port of Long Beach, August 30, 2005.
29	Sandia National Laboratories. 2004. Guidance on Risk Analysis and Safety Implications of a Large
30	Liquefied Natural Gas (LNG) Spill Over Water. Sandia National Laboratories, Albuquerque, NM
31	87185 and Livermore, California 94550. Report for the U.S. Department of Energy's National
32	Nuclear Security Administration under contract DE-AC04-94AL85000.

1 2	Santa Barbara County. 1995. <i>Environmental Thresholds and Guidelines Manual</i> . Prepared by Planning and Development Department. January 1995.
3	Synolakis, C. 2003. Tsunami and Seiche. Earthquake Engineering Handbook, Chapter 9. CRC Press.
4 5	Tindell, Bruce and Jun Zhang. 2004. Liquid Pipeline Leak Detection;: The ESSO Experience. Pipeline & Gas Journal 231:22, 40-42, Oildom, 2004.
6 7 8	U.S. Army. 2001. Draft Medical NBC Hazard Analysis of Chemical-Biological-Radiological-Nuclear High Explosive Threat, Possible Scenarios and Planning Requirements. Army Office of the Surgeon General. October.
9 10 11	United States Army Corps of Engineers (USACE). 2006. Preliminary Waterborne Commerce Statistics Calendar Year 2006, Waterborne Commerce National Totals and Selected Inland Waterways for Multiple Years.
12 13	2005. Waterborne Commerce of the United States Calendar Year 2005, Part 4, Waterways and Harbors Pacific Coast, Alaska and Hawaii.
14 15	2004. Waterborne Commerce of the United States Calendar Year 2004, Part 4, Waterways and Harbors Pacific Coast, Alaska and Hawaii.
16 17	2003. Waterborne Commerce of the United States Calendar Year 2003, Part 4, Waterways and Harbors Pacific Coast, Alaska and Hawaii.
18 19	2002. Waterborne Commerce of the United States Calendar Year 2002, Part 4, Waterways and Harbors Pacific Coast, Alaska and Hawaii.
20 21	2001. Waterborne Commerce of the United States Calendar Year 2001, Part 4, Waterways and Harbors Pacific Coast, Alaska and Hawaii.
22 23 24 25	United States Army Corps of Engineers and Los Angeles Harbor Department (USACE and LAHD). 1992. Final Environmental Impact Statement/Environmental Impact Report for the Deep Navigation Improvements, Los Angeles and Long Beach Harbors, San Pedro Bay, California. September.
26	U.S. Census Bureau. 2003. GIS data available from www.census.gov. Accessed in July 2003.
27 28 29	United States Coast Guard (USCG). 2004. The Essence of the Coast Guard: America's Maritime Guardians. Website available at: http://www.thehighschoolgraduate.com/profiles/uscg . Accessed: August 19.
30	2003. Pollution Accidents in and around US waters – Internet Version. August.

- 1 U.S. General Accounting Office. 2003. Homeland Security, Voluntary Initiatives are Underway at
- 2 Chemical Facilities, but the Extent of Security Preparedness is Unknown. GAO-03-439. March.
- Willis, H. H., A. R. Morral, T. K. Kelly, J. Medby. 2005. Estimating Terrorism Risk. RAND Corporation, Santa Monica, Calif. RAND Publication MG388.
- 5 Zhang. Dr. Jun and Dr Enea Di Mauro. 2000. Implementing a Reliable Leak Detection System on a Crude
- 6 Oil Pipeline. 26th Environmental Symposium & Exhibition, California, March 27-30, 2000. REL
- 7 Instrumentation Limited, Armstrong House, Brancaster Road, Manchester M1 7 ED, UK. Tel. 44-
- 8 161-236 8001/228 3210.

3.13 Utilities and Public Services

- Akhter, F. 2007. L.A. Department of Water/Power, April 30. Personal communication
- 11 California Integrated Waste Management Board (CIWMB). 2007. Bradley Landfill West and West
- 12 Extension Landfill Facility Data. Website:
- http://www.ciwmb.ca.gov/Landfills/ComplyStudy/DB/general.asp?ID=19-AR-0008. Accessed:
- December 18, 2007.
- 15 _____ . 2007. Web site accessed November 17.
- http://www.ciwmb.ca.gov/SWIS/detail.asp?PG=DET&SITESCH=16-AA0021&OUT=HTML.
- 17 _____. 2004. Construction and Demolition Debris. Website: http://www.ciwmb.ca.gov/ConDemo/.
- 18 Accessed: May 29 2007.
- 19 City of Lake Elsinore. 2006. Community Services and Utilities Background Report. Prepared by
- Mooney Jones & Stokes and used as a resource to update the City of Elsinore General Plan.
- 21 January.
- 22 Comfort, Frank. 2007. Captain, Los Angeles Fire Department, May. Personal communication.
- Flores, Officer. 2006. Personal communication, June 7.
- Frasier, Captain. 2006. Los Angeles Fire Department. Personal communication.
- Gooding, P. 2007. Port of Los Angeles. May. Personal communication
- Gumaer, Dave. 2007. Operations Manager. Terminal Island Treatment Plan; City of Los Angeles
- 27 Department of Public Works, Bureau of Sanitation. Personal communication.
- 28 _____ . 2004. Operations Manager. Terminal Island Treatment Plan; City of Los Angeles Department
- of Public Works, Bureau of Sanitation. Personal communication.

1 2	Haddadian, Vahik. 2004. Electrical Engineer, Los Angeles Harbor Department. Personal communication, September 2.
3 4	Hawks, Ken. 2004. Sergeant, Los Angeles Harbor Department (LAHD). Personal communication, October.
5 6	Hix, Todd. 2004. Supervisor Mate, Los Angeles Fire Department, Fire Station 111. Personal communication, October.
7 8 9 10	Holloway. 2002. Los Angeles Department of Water and Power. Personal communication. Joe, Richard. 2005. Los Angeles Harbor Department. Personal communication. Jones & Stokes. 2002. Recirculated Draft Supplemental Environmental Impact Report, West Channel/Cabrillo Marina Phase II Development Project (Cabrillo Way Marina). (J&S 02358).
11 12	Kleckner, Mark. 2004. Captain, Los Angeles Fire Department, Fire Station 40. Personal communication, October.
13	Los Angeles Department of Water and Power (LADWP). 2005. Urban Water Management Plan.
14 15 16	Los Angeles, City of. 2006a. L.A. CEQA Thresholds Guide: Your Resource for Preparing CEQA Analyses in Los Angeles. Prepared by the City of Los Angeles. Available at: http://www.cityofla.org/EAD/EADWeb-AQD/thresholdsguide.htm .
17	2006b. Solid Waste Integrated Resources Plan (SWIRP). Prepared by LADWP.
18 19	2005. Recovering Energy, Natural Resources, and Economic Benefit from Waste for Los Angeles Plan (RENEW LA).
20	2001. Fire Protection and Prevention Plan Element of the City of Los Angeles General Plan.
21	1995. Public Facilities and Services Element of the City of Los Angeles General Plan.
22	Los Angeles Harbor Department (LAHD). 2005. Recycling and Waste Diversions.
23 24	Pacific L.A. Marine Terminal LLC (PLAMT). 2007. Classes and Characteristics of Tankers. Online at http://www.pacificenergypier400.com/index2.php?id=16 , accessed October 2007.
25	Pesich, M. 2006. Los Angeles Fire Department. Personal Communication.
26 27	Porras, J. 2007. L.A. Department of Water/Power – Harbor District Eng. Squad, May 14. Personal communication.
28	Provinchain, Cheryl. 2007. Senior Management Analyst, LAHD Port Police. Personal communication.

2	communication, November.
3	Sanitation Districts of Los Angeles County. 2007. Status Report on the Development of a Waste-by-Rail System and the Evaluation of Alternative Technologies. Report No. 15. July.
5 6	Spec Services. 2005. Conceptual Design Study Report: Pacific Energy Pier 400, Berth 408. Prepared for Pacific Energy Partners, L.P. October.
7	Spencer, Captain; 2006. Los Angeles Fire Department. Personal Communication.
8 9 10	Sunshine Canyon Landfill, Browning Ferris Industries (Sunshine Landfill). 2006. Frequently Asked Questions About Sunshine County Landfill – Capacity/Lifespan. Website available at: http://www.sunshinecanyon.landfill.com/faqs/ .
11	Tseng, Eugene. 2007. Consultant to the City of Los Angeles. Personal communication. November.
12 13 14 15	United States Army Corps of Engineers and Los Angeles Harbor Department (USACE and LAHD). 1992. Final Environmental Impact Statement/Environmental Impact Report for the Deep Navigation Improvements, Los Angeles and Long Beach Harbors, San Pedro Bay, California. September.
16 17	U.S. Green Building Council. 2007. About the LEED Green Building Rating System. Web site: http://www.usgbc.org/ShowFile.aspx?DocumentID=3330 . Accessed 18 May 2007.
18	3.14 Water Quality, Sediments, and
19	Oceanography
20 21	AMEC Earth and Environmental, Inc. (AMEC). 2007. Los Angeles Harbor Enhanced Monthly Water Quality Study, Draft Final Report prepared for the Port of Los Angeles.
22 23	Baker & O'Brien. 2007. Southern California Crude Oil Outlook, 2007 – 2040. Prepared for Plains All American Pipeline, L.P., August 30.
24 25 26	Bishop, J. 2006. Addressing Heavy Metals from Atmospheric Deposition in the Los Angeles Region TMDLs. Los Angeles Regional Water Resources Control Board. Presentation at 9 February 2006 Workshop.
27 28 29	Brown, J. and S. Bay. 2007. Assessment of best management practice (BMP) effectiveness for reducing toxicity in urban runoff. Pages 207-226 In S.B. Weisberg and K. Miller (eds.) Southern California Coastal Water Research Project Biennial Report, 2005-2006.
30 31	California Department of Transportation. 2004. BMP Retrofit Pilot Program. Final Report. Report CTSW-RT-01-050. Caltrans, Division of Environmental Analysis, Sacramento, CA.

Rongavilla, Pons. 2004. Mechanical Engineer, Los Angeles Harbor Department, Personal

1 2 3 4	Harbor Environmental Projects (HEP). 1980. <i>The Marine Environment in Los Angeles-Long Beach Harbors During 1978</i> . Marine Studies of San Pedro Bay, California, Part 17. Allan Hancock Foundation and Office of Sea Grant Programs, Institute of Marine and Coastal Studies, University of Southern California.
•	Chirolotty of Bouldern Cumormu.
5	Long, E.R., D.D. MacDonald, S.L. Smith, and F.D. Calder. 1995. Incidence of Adverse Biological
6 7	Effects within the Ranges of Chemical Concentrations in Marine and Estuarine Sediments. Environmental Management 19:81-97.
8	Los Angeles, City of. 2006. L.A. CEQA Thresholds Guide: Your Resource for Preparing CEQA
9 10	Analyses in Los Angeles. Prepared by the City of Los Angeles. Available at: http://www.cityofla.org/EAD/EADWeb-AQD/thresholdsguide.htm.
11 12 13	Los Angeles Harbor Department. (LAHD). 2007. Dominguez Watershed Effects of Marine and Estuarine Hydrodynamics on Pollutant Transport. Final Report prepared for California State Water Resources Control Board under SWRCB Contract No. 03-086-554-1.
14 15	1983. Final Risk Management Plan, An Amendment to the Port of Los Angeles Port Master Plan.
16 17	MBC Applied Environmental Sciences (MBC). 2005. 2005 Annual Report, Storm Water Discharge Monitoring, Port of Long Beach. Prepared for Port of Long Beach, Planning Division.
18	MEC Analytical Systems, Inc (MEC). 1988. Biological Baseline and Ecological Evaluation of Existing
19 20	Habitats in Los Angeles Harbor and Adjacent Waters. Final Report. Prepared for Port of Los Angeles.
21 22	MEC and Associates. 2002. Final Ports of Long Beach and Los Angeles Year 2000 Biological Baseline Study of San Pedro Bay. Prepared for Port of Long Beach and Port of Los Angeles.
23	Neff, J.M. 1987. Biological effects of drilling fluids, drill cuttings, and produced waters. Pg 469-538 In D.F.
24 25	Boesch and N.N Rabelais (eds) Long Term Environmental Effects of Offshore Oil and Gas Development. Elsevier Applied Science, New York NY.
26	Sabin, L.D., J.H. Lin, M.T. Venecia, A.M. Winer, K.C. Schiff, and K.D. Stolzenbach. 2007. Dry
27 28	deposition and resuspension of particle-associated metals near a freeway in Los Angeles. Pages 77-86 In S.B. Weisberg and K. Miller (eds.), <i>Southern California Coastal Water Research</i>
29	Project Biennial Report, 2005-2006.
30	Schiff, K.C., J. Brown and D. Diehl. 2006. Extent and magnitude of copper contamination in marinas of
31 32	the San Diego region, CA USA. Southern California Coastal Water Research Project. Westminster, CA.
33	Stolzenbach, K. 2006. Atmospheric Deposition in the Los Angeles Coastal Region. UCLA Institute of
34 35	the Environment and Southern California Coastal Water Research Project. Presentation at 9 February 2006 Workshop.

1 2	Sverdrup, H.U., M.W. Johnson, and R.H. Fleming . 1942. <i>The Oceans: Their Physics, Chemistry, and General Biology</i> . Page 202.
3	Regional Water Quality Control Board (RWQCB). 1994. Water Quality Control Plan: Los Angeles Region Basin Plan for the Coastal Watersheds of Los Angeles and Ventura Counties.
5 6	SWRCB. 2006. Proposed 2006 CWA Section 303(d) List of Water Quality Limited Segments. Available at www.swrcb.ca.gov/tmdl/303d_lists2006.html .
7 8	Tetra Tech. 2007. Preliminary Review of Environmental and Geological Conditions in the Vicinity of the Proposed Pacific Energy Pipeline. Letter Report submitted to Ken Ragland, LAHD.
9 10 11	United States Army Corps of Engineers (USACE). 2004. Regional Sediment Characterization. Los Angeles Regional DMMP-FS. Baseline Conditions (F3) Technical Appendix. U.S. Army Corps of Engineers, Los Angeles District.
12 13 14 15	United States Army Corps of Engineers and Los Angeles Harbor Department (USACE and LAHD). 1992. Final Environmental Impact Statement/Environmental Impact Report for the Deep Navigation Improvements, Los Angeles and Long Beach Harbors, San Pedro Bay, California. September.
16 17	1984. Appendices for Los Angeles/Long Beach Harbor Channel Improvements and Landfill Development.
18 19 20	United States Environmental Protection Agency and United States Army Corps of Engineers (USEPA and USACE). 2000. Water Quality Standards; Establishment of Numeric Criteria for Priority Toxic Pollutants for the State of California. Final Rule. <i>Federal Register</i> 65(97): 31681-31719.
21 22	1998. Inland Testing Manual. EPA-823-F-98-005.United States Environmental Protection Agency (USEPA). 1986. Quality Criteria for Water. EPA 440/5-86-001.
23 24 25	1993. Coastal Nonpoint Pollution Control Program: Program Development and Approach Guidance. Web site: http://www.epa.gov/OWOW/NPS/MMGI/chapter4/table416.gif
26 27 28	1991. Evaluation of Dredged Material Proposed for Ocean Disposal (Testing Manual). USEPA Office of Marine and Estuaries Protection and Department of the Army, USACE. Washington D.C USEPA-503/8-91/001.
29 30 31	Wang, H.V., A. Cialone, and P. Rivers. 1995. <i>Numerical hydrodynamic modeling in support of water quality and ship simulation models in Los Angeles Harbor</i> . Miscellaneous Paper CERC-95-1, U.S. Army Engineers Waterways Experiment Station, CE. Vicksburg, Mississippi.
32 33 34	Weston Solutions. 2007. Characterization of Sediment Contaminant Flux for the Inner Harbor and Outer Harbor Waterbodies to Support TMDL Implementation, Ports of Los Angeles and Long Beach Final Report.

1

9

18

21

3.15 **Population and Housing**

- California Energy Commission (CEC). 2007. Transportation Energy Forecasts for the 2007 Integrated 2 Energy Policy Report. Final Staff Report, CEC-600-2007-009-SF. August. 3
- Los Angeles, City of. 2006. L.A. CEQA Thresholds Guide: Your Resource for Preparing CEQA 4
- 5 Analyses in Los Angeles. Prepared by the City of Los Angeles. Available at:
- http://www.cityofla.org/EAD/EADWeb-AQD/thresholdsguide.htm. 6
- . 2005. Demographic Research Unit. City of Los Angeles Population & Housing Profile. 7
- http://www.cityplanning.lacity.org. (Statistical Information: Annual Report on Growth and 8
 - Infrastructure; Local Area Statistics Population and Housing Estimates for the City, Harbor Area
- Planning Commission and Community Plan Areas: Harbor Gateway; Port Area; San Pedro; 10
- Wilmington-Harbor City.) 11
- United States Census Bureau. 2007. Table DP-11, 1990 and 2000; General Demographic Characteristics: 12
- Housing, Population, 2004. For City of Long Beach. Web site: http://factfinder.census.gov. 13
- Accessed December 3. 14
- . 2006. 2004 American Community Survey. http://factfinder.census.gov. Accessed January 23, 15 2006. 16
- United States Army Corps of Engineers and Los Angeles Harbor Department (USACE and LAHD). 17
 - 1992. Final Environmental Impact Statement/Environmental Impact Report for the Deep
- Navigation Improvements, Los Angeles and Long Beach Harbors, San Pedro Bay, California. 19
- September. 20

4.0 **Cumulative Analysis**

- Angulo, Al. 2004. City of Los Angeles Fire Department, April. 22
- Bautista, A. 2007. L.A. Department of Water/Power. Personal communication. May. 23
- Barlow, J. 1995. The Abundance of Cetaceans in California Waters. Part 1. Ship Surveys in Summer 24 and Fall of 1991. Fishery Bulletin 93: 1-14. 25
- Borrero, Ph.D., J., S. Cho, J.E. Moore II, Ph.D., H.W. Richardson, C. Synolakis, Ph.D. 2005. Could it 26 Happen Here? Civil Engineering. April. 27
- California Air Resources Board (CARB). 2007. Draft California Greenhouse Gas Inventory (millions of 28
- metric tonnes of CO2 equivalent) By IPCC Category. November. Online at 29
- http://www.arb.ca.gov/cc/inventory/data/tables/rpt_Inventory_IPCC_All_2007-11-19.pdf, 30
- accessed April 2008. 31

1	2006. Diesel Particulate Matter Exposure Assessment Study for the Ports of Los Angeles and Long Beach – Final Report.
3	Calambokidis, J. 1995. "Blue Whales off California." Whalewatcher 29(1):3-7.
3	Calamboxidis, J. 1995. Blue whales on Camornia. whatewatcher 29(1).5-7.
4	Calambokidis, J., G.H. Steiger, J.C. Cubbage, K.C. Balcomb, C. Ewald, S. Kruse, R. Wells, and R. Sears.
5	1990. Sightings and Movements of Blue Whales off Central California 1986-88 from Photo-
6	Identification of Individuals. Report to the International Whaling Commission, Special Issue
7	12:343-348. 14-18 December 1995 (Abstract). Society for Marine Mammalogy, Lawrence,
8	Kansas.
9	Carretta, J. V., J. Barlow, K. A. Forney, M. M. Muto, and J. Baker. 2001. U.S. Pacific Marine Mammal
10	Stock Assessments. NMGS, Southwest Fisheries Science Center. NOAA Technical
11	Memorandum NOAA-TM-NMFS-SWFSC-317.
12	Comfort, Frank. 2007. Captain, Los Angeles Fire Department, May. Personal communication.
13	Congressional Research Service (CRS). 2004. Port and Maritime Security: Potential for Terrorist Nuclear
14	Attack Using Oil Tankers. CRS Report RL31733.
15	Energy Information Administration (EIA). 2007. World Carbon Dioxide Emissions from the Use of
16	Fossil Fuels. Online at http://www.eia.doe.gov/emeu/iea/carbon.html. Table H.1co2
17	(http://www.eia.doe.gov/pub/international/iealf/tableh1co2.xls).
18	2005. Impact of Indian Ocean Tsunami on Energy Markets. January 11, 2005.
19	Gumaer, Dave. 2007. Operations Manager. Terminal Island Treatment Plan; City of Los Angeles
20	Department of Public Works, Bureau of Sanitation. Personal communication.
21	Long Beach, City of. 2007. Long Beach, California Municipal Code. Web site:
22	http://municipalcodes.lexisnexis.com/codes/longbeach/
23	Los Angeles, City of. 2006. L.A. CEQA Thresholds Guide: Your Resource for Preparing CEQA
24	Analyses in Los Angeles. Prepared by the City of Los Angeles. Available at:
25	http://www.cityofla.org/EAD/EADWeb-AQD/thresholdsguide.htm.
26	Los Angeles, County of. 2007. Los Angeles, California County Code. Web site:
27	http://ordlink.com/codes/lacounty/index.htm
28	Los Angeles Department of Water and Power (LADWP). 2005. Urban Water Management Plan.
29 30	Los Angeles Harbor Department (LAHD) and Port of Long Beach. 2006. Final 2006 San Pedro Bay Ports Clean Air Action Plan (CAAP).

1 2	Los Angeles Harbor Department (LAHD). 1983. Risk Management Plan with Amendments. Los Angeles, California. November.
3	Ludwig, E.A. 1927. History of the Harbor District of Los Angeles. Historic Record Company, Inc.,
4	California.
5	National Oceanic and Atmospheric Administration (NOAA). 2005. Center for Operational
6	Oceanographic Products and Services (CO-OPS), Station Information for Los Angeles, CA.
7	National Marine Fisheries Service (NMFS). 2008. Blue Whale (Balaenoptera musculus). Office of
8	Protected Resources, NOAA Fisheries. Available at:
9	http://nmfs.noaa.gov/pr/species/mammals/cetaceans/bluewhale.htm. (Accessed: 21 April 2008).
10	MEC Analytical Systems, Inc (MEC). 1988. Biological Baseline and Ecological Evaluation of Existing
11	Habitats in Los Angeles Harbor and Adjacent Waters. Final Report. Prepared for Port of Los
12	Angeles.
13	MEC and Associates. 2002. Final Ports of Long Beach and Los Angeles Year 2000 Biological Baseline
14	Study of San Pedro Bay. Prepared for Port of Long Beach and Port of Los Angeles.
15	Moffatt and Nichol. 2007. Tsunami Hazard Assessment for the Ports of Long Beach and Los Angeles.
16	Final Report prepared for Port of Long Beach, April.
17	Parsons. 2006. San Pedro Bay Ports Rail Study Update. Executive Summary. Prepared for Port of Los
18	Angeles and Port of Long Beach. December. Web site:
19	http://www.portoflosangeles.org/DOC/REPORT_SPB_Rail_Study_ES.pdf
20	Provinchain, Cheryl. 2007. Senior Management Analyst, LAHD Port Police. Personal communication.
21	Sandia National Laboratories. 2004. Guidance on Risk Analysis and Safety Implications of a Large
22	Liquefied Natural Gas (LNG) Spill Over Water. Sandia National Laboratories, Albuquerque, NM
23	87185 and Livermore, California 94550. Report for the U.S. Department of Energy's National
24	Nuclear Security Administration under contract DE-AC04-94AL85000.
25	Sanitation Districts of Los Angeles County. 2007. Status Report on the Development of a Waste-by-Rai
26	System and the Evaluation of Alternative Technologies. Report No. 15. July.
27	Stinson, M. L. 1984. Biology of Sea Turtles in San Diego Bay, California, and in Northeastern Pacific
28	Ocean. Masters Thesis, San Diego State University, San Diego.
29	Sunshine Canyon Landfill, Browning Ferris Industries (Sunshine Landfill). 2006. Frequently Asked
30 31	Questions About Sunshine County Landfill – Capacity/Lifespan. Website available at: http://www.sunshinecanyon.landfill.com/faqs/ .
32	Synolakis, C. 2003. Tsunami and Seiche. Earthquake Engineering Handbook, Chapter 9. CRC Press.

South Coast Air Basin (SCAB). 2007. Air Quality Management Plan (AQMP) and the Multiple Air 1 Toxics Exposure Study (MATES-II) 2 South Coast Air Quality Management District (SCAQMD). 2008. The Multiple Air Toxics Exposure 3 Study III (MATES-III) for the South Coast Air Basin. Planning Division. 4 2000. The Multiple Air Toxics Exposure Study II (MATES-II) for the South Coast Air Basin. 5 Planning Division. 6 United States Army Corps of Engineers and Los Angeles Harbor Department (USACE and LAHD). 7 1992. Final Environmental Impact Statement/Environmental Impact Report for the Deep 8 Navigation Improvements, Los Angeles and Long Beach Harbors, San Pedro Bay, California. 9 September. 10 United States Department of Transportation (USDOT) Maritime Administration (MARAD). 2005. 11 Foreign Waterborne Trade Statistics. 12 NOAA and U.S. Fish and Wildlife Service (USFWS). 1998a. Recovery Plan for U.S. Pacific 13 Populations of the East Pacific Green Turtle (Chelonia mydas). Silver Springs, MD. NOAA 14 Fisheries. 15 Recovery Plan for the U.S. Pacific Populations of the Olive Ridley Turtle 16 (Lepodochelys olivacea). Silver Springs, MD. NOAA Fisheries. 17 1998c. Recovery Plan for the U.S. Pacific Populations of the Loggerhead Turtle (Caretta 18 caretta). Silver Springs, MD. NOAA Fisheries. 19 ____. 1998d. Recovery Plan for the U.S. Pacific Populations of the Leatherback Turtle (*Dermochelys* 20 coriacea). Silver Springs, MD. NOAA Fisheries. 21 Yin, P. 2006. P.E., Senior Structural Engineer, Los Angeles Harbor Department. Personal 22 communication. May. 23 Willis, H. H., A. R. Morral, T. K. Kelly, J. Medby. 2005. Estimating Terrorism Risk. RAND Corporation, 24 Santa Monica, Calif. RAND Publication MG388. 25 Walsh, D. 2002. Personal Communication. 26 **Environmental Justice** 5.0 27 California State Lands Commission (CSLC). 2002. Environmental Justice Policy. October 1. 28 Citro, C.F., and R.T. Michael. 1995. Measuring Poverty: A New Approach. National Academy of 29 Sciences. Washington, DC: National Academy Press. 30

1 2 3	Council on Environmental Quality (CEQ). 1997. Environmental Justice; Guidance Under the National Environmental Policy Act. Executive Office of the President, Washington, D.C. December 10, 1997 [released July 1998].
4 5	Los Angeles, City of. 2006. L.A. CEQA Thresholds Guide: Your Resource for Preparing CEQA Analyses in Los Angeles. Prepared by the City of Los Angeles. Available at:
6	http://www.cityofla.org/EAD/EADWeb-AQD/thresholdsguide.htm.
7	Los Angeles Department of City Planning. 2005. Community Plan Areas, 2005. Web site:
8	http://cityplanning.lacity.org/.
9	United States Army Corps of Engineers and Los Angeles Harbor Department (USACE and LAHD).
10	1992. Final Environmental Impact Statement/Environmental Impact Report for the Deep
11	Navigation Improvements, Los Angeles and Long Beach Harbors, San Pedro Bay, California.
12	September.
13	U.S. Census Bureau. 2000. 2000 Decennial Census of Population and Housing. Summary File 1, P8
14	(Hispanic or Latino by race; Universe = Total population), and Summary File 3, P88 (Ratio of
15	income in 1999 to poverty level; Universe = Population for whom poverty status is determined)
16	Washington, D.C.: U.S. Department of Commerce, Economics and Statistics Administration.
17	U.S. Department of Housing and Urban Development (HUD). 2007. Fair Market Rents. Online at
18	http://www.huduser.org/datasets/fmr.html, accessed May 2007.
19	U.S. Environmental Protection Agency (USEPA). 1999. Final Guidance for Consideration of
20	Environmental Justice in Clean Air Act 309 Reviews. July.
21 22	1998. Final Guidance for Incorporating Environmental Justice Concerns in EPA's NEPA Compliance Analyses. April.
22	Computance Analyses. April.
23	6.0 Comparison of Alternatives
24	Baker & O'Brien. 2007. Southern California Crude Oil Outlook, 2007 – 2040. Prepared for Plains All
25 25	American Pipeline, L.P., August 30.
	7.0 Sociocopomio Anglysis
26	7.0 Socioeconomic Analysis
27	Bureau of Economic Analysis (BEA). 2005. Regional Economic Information System: Table CA25,
28	Total Full-time and Part-time Employment by industry – Los Angeles, CA (number of jobs).
29	U.S. Department of Commerce. Web site: http://www.bea.gov .
30	California Department of Finance (DOF). 2005. Table E-4. Population Estimates.
31	Christiansen, Bent. 2007. Port Pilot. Port of Los Angeles. E-mail to Robel Afewerki. September 26.

1	Los Angeles, City of. 2006. Los Angeles Department of City Planning (LADCP) Local Area Profile:
2	Population and Housing Estimates. Web site: http://cityplanning.org . Accessed January 23, 2006
3	2005. Demographic Research Unit. City of Los Angeles Population & Housing Profile.
4	http://www.cityplanning.lacity.org. (Statistical Information: Annual Report on Growth and
5	Infrastructure; Local Area Statistics Population and Housing Estimates for the City, Harbor Area
6	Planning Commission and Community Plan Areas: Harbor Gateway; Port Area; San Pedro;
7	Wilmington-Harbor City.)
8	Los Angeles County Economic Development Corporation (LAEDC). 2004. Los Angeles Stats
9	(frequently requested statistics for Los Angeles and surrounding counties). July.
10	2002. South Bay, Los Angeles County. California 2002-2003 Economic Overview & Forecas
11	October.
12	No date. Pacific Energy Partners, L.P. Crude Oil Terminal at Pier 400 in the Port of Los
13	Angeles Revised Economic Impact Statement.
14	Los Angeles Harbor Department (LAHD). 2007. Economic Impacts of the Port of Los Angeles. Prepared
15	by Martin Associates for the Port of Los Angeles. August 20.
10	Southern California Association of Governments (SCAG). 2004a. The State of the Region: The
16 17	Economy.
18	2004b. SCAG Region Total Labor Force, Employment, and Unemployment Rate, 1975-2000.
19 20	U.S. Census Bureau. 2005a. 2000 Summary File 3, Table P53. Web site: http://factfinder.census.gov . Accessed November, 2005.
21 22	2005b. 2000 Summary File 3, Table DP-4. Web site: http://factfinder.census.gov . Accessed November, 2005.
23	Walsh, D. 2007. Email from Dave Walsh (LAHD) to Chris Cannon (LAHD). October 31.
24	8.0 Growth-Inducing Impacts
25	No references.
26	9.0 Significant Irreversible Changes
20	3
27	No references.

10 References

This page intentionally left blank.